Development Applications Committee Meeting 15 September 2020



ATTACHMENTS DISTRIBUTED UNDER SEPARATE COVER

DAC 15/09/2020 - DA2018/01331 - 15 DUNCAN CLOSE, ELERMORE VALE - STAGED DEVELOPMENT - RESIDENTIAL - MULTI DWELLING HOUSING (49 DWELLINGS) AND 50 LOT COMMUNITY TITLE SUBDIVISION

PAGE 3	ITEM-35	Attachment A:	Submitted Plans
PAGE 18	ITEM-35	Attachment B:	Draft Schedule of Conditions
PAGE 42	ITEM-35	Attachment C:	Processing Chronology
PAGE 45	ITEM-35	Attachment D:	General Terms of Approval - Subsidence Advisory NSW
PAGE 51	ITEM-35	Attachment E:	General Terms of Approval - NSW Rural Fire Service

ATTACHMENTS DISTRIBUTED UNDER SEPARATE COVER

DAC 15/09/2020 - DA2018/01331 - 15 DUNCAN CLOSE, ELERMORE VALE - STAGED DEVELOPMENT - RESIDENTIAL - MULTI DWELLING HOUSING (49 DWELLINGS) AND 50 LOT COMMUNITY TITLE SUBDIVISION

ITEM-35 Attachment A: Submitted Plans

PROPOSED RESIDENTIAL DEVELOPMENT - AMENDED LAYOUT LOT 1, D.P. 1197128, No. 15 DUNCAN CLOSE, ELERMORE VALE STERLING PROPERTY GROUP PTY LTD

INDEX

SH 12

SH 13

SH 14 SH 15

SH 16

INDEX	
SH 1	COVER SHEET
SH 2	SITE SURVEY PLAN
SH 3	STAGING PLAN
SH3A	ROAD AND LOT LAYOUT PLAN
SH 4	OVERALL DWELLING TYPOLOGIES & LANDSCAPE AREAS
SH 5	OVERALL SITE LAYOUT PLAN
SH 6	OVERALL DWELLING FLOOR PLANS
SH 7	SHADOW DIAGRAMS
SH 8	SHADOW DIAGRAMS
SH 9	ENLARGED FLOOR PLANS & ELEVATIONS
SH 10	ENLARGED FLOOR PLANS & ELEVATIONS
SH 11	ENLARGED FLOOR PLANS 7 ELEVATIONS

BOUNDARY - INTERNAL DRIVEWAY ELEVATIONS & BBQ DETAIL BOUNDARY - INTERNAL DRIVEWAY ELEVATIONS & FENCING DETAILS SITE CROSS SECTIONS - VISUAL PRIVACY DETAIL & TYPICAL BUILDING SECTIONS

Assessor Name: Accreditation no.: Certificate date: Dwelling Address: 15 Duncan Close Elermore Vale, NSW 2287

ENLARGED FLOOR PLANS & ELEVATIONS

ENLARGED FLOOR PLANS & ELEVATIONS

THESE PLANS TO BE READ IN CONJUNCTION WITH ALL SUPPORTING CONSULTANT'S CURRENT DOCUMENTATION

BUSHFIRE PRONE LAND REFER TO ATTACHED BUSHFIRE REPORT FOR CONSTRUCTION BAL & SCHEDULE

STORMWATER REFER TO ENGINEERS PLANS

LANDSCAPING REFER TO LANDSCAPE PLANS





				В	BASIX						
				150	Juncan Close						
			SUMMARY O	F BASIX CO	DMMITMENT	S FOR EAC	H UNIT				
This is a summary of the BASIX Commitments as detailed in the BASIX Cortificate.				Heating	Living	1 Phase A/C Zoned			EER 3.0 - 3.5		
Refer to the CURRENT BASIX Certificate for Complete details.				8.	System	Bedrooms	1 Phase A/C Zoned		EER 3.0 - 3.5		
For definitions refer to basic raw gov. au				Ventilation	1 x Bathroom	Fan ducted to exterior		Manual on/off			
WATER COMMITMENTS			Kitchen		Fan ducted to exterior		Manual on/off		onfoff		
Fixtures			Laundry		Fan ducted to exterior		Manual on/off		'floire		
3 Star Shower Heads Yes (> 6 but <= 7.5 L/min)			Natural	Window/Skylight in Kitchen			Yes	100			
5 Star Kitchen / Basi	n Taps	Yes	3 Star Toilet	Yes	Lighting	Window/Skylight in Bathrooms/		ilets	Yes	as d	rawn
Alternative Water	40-2		CONTROL BOOK OF THE PARTY	escario de la companio del companio de la companio del companio de la companio della companio de la companio della companio de	Artificial	Number of be-	drooms	3	Dedica	sted	Yes
Minimum Tank Size (L) 4	000 Cc	ollected from Roof Area	(m2) 100	Lighting	Number of Living/Dining rooms		-1	Dedica	sted	Yes
Tank Connected To:					(rooms to be	Kitchen		Yes	Dedica	ated	Yes
All Toilets	Yes		Laundry WiM Cold Tap	Yes	primarily lit by	All Bathrms/T	oilets	Yes	Dedica	eled	Yes
One Outdoor Tap	Yes				fluorescent or	Laundry		Yes	Dedica	stod	Yes
THERMAL COMFOR	T COMMI	TMENTS	- Refer to TPA Specifica	ation on plans	LED lights)	All Hallways		Yes	Dedica	bela	Yes
ENERGY COMMITME	NTS				OTHER COM	MITMENTS	Spice Spiron				7
Hot Water Gas In	slantaneou	s 6 Star			Outdoor & Ind	loar clathes line	s Yes Ventilate	d refriger	rator spa	ice	Yes
Castles Living		Owner A.	C Zogod	FFR 30-35	Stewelflung	1	Gas receiving & playtric	OWED			-



SCALE NTS @ A2

	CALCUL	ATIONS	
TOTAL SITE AREA	20920,00m²	TOTAL NUMBER OF VILLA DWELLINGS	49
LIMITED GROWTH PRECINT	R2	ALL DWELLINGS HAVE 3 BEDROOM WITH DOUBLE GARAG	BE .
REQUIRED LANDSCAPING (30% OF SITE AREA) DCP 2017 - RESIDENTIAL DEVELOPMENT 3 03 - PART D	6276.00m²	MINIMUM PRIVATE OPEN SPACE REQUIRED PER DWELLING	16.00m
TOTAL LANDSCAPED AREAS PROVIDED (35.00% OF SITE AREA DCP 2017 - RESIDENTIAL DEVELOPMENT 3.03 - PART D) 7331.00m²	TOTAL NUMBER OF PRIVATE PARKING SPACES PER DWELLING	2
		TOTAL NUMBER OF STANDARD VISITOR PARKING SPACES	8
REQUIRED DEEP SOIL PLANTING (15% OF SITE AREA) DCP 2017 - RESIDENTIAL DEVELOPMENT 3.03 - PART D.	3138.00m²	TOTAL NUMBER OF ACCESSIBLE PARKING SPACES	2
DEEP SOIL PLANTING PROVIDED (21.40% OF SITE AREA) DCP 2017 - RESIDENTIAL DEVELOPMENT 3.03 - PART D.	4468.00m²	TOTAL NUMBER OF MOTOR CYCLE PARKING SPACES	5
FLOOR SPACE RATIO	.24:1	TOTAL NUMBER OF DESIGNATED BUNDED CARWASH BAYS	1.
COMMUNAL AREA REQUIRED - 5%	1046.00m²	BICYCLE STORAGE AREA TO BE IN PRIVATE GARAGES & COURTY	/ARDS
COMMUNAL RECREATION AREA PROVIDED	1098,10m²		

		EN	RGY					
	Navemb	r 2019		BSA Reference: 1	10912			
Building Sustainability Asset		Ph: (02) 4962 3439	Floor Construc	tion Covering			:Ac	ided Insulsion
enquirles@buildingsustainat	nquirles@buildingsustainability.net.au www.buildingsustainability.net.au		Concrete	As drawn	1			none
March March Control Control Control Control	important Note	CONTRACTOR CONTRACTOR ACCORDANCE						
the following specification was use the Assessor Certificate and takes	at to achieve the tr precedence over a	ermal performance values indicated on inv other specification.	Windows	Glass and frame t	ype	U Value	SHGC Range	Area sq m
If different construction elements are applied then the Assessor Certificate is no longer valid.		ALM-001-01 A	Aluminium Type A	A Single clear	6.70	0.51 - 0.63	As drawn	
Thermal Performance	ALM-002-01 A	Aluminium Type 8	Single clear	6.70	0.63 - 0.77	As drawn		
External Wall Construction		Added Inswistion						
Brick Veneer & Lightweight		are awning windows. &						
			Type B windows a	are double hung windo	us, sliding winds	us & doors,	fixed windows, stack	or doors, louwes
internal Wall Construction		Added Insulation	Skylights	Glass and frame t	ype	U Va	lue SHGC	Area sq m
Plasterboard on studs		none			Viet I			000000000
				nives are according to a SHGC is within the			ts may be used if	ma U value
Ceiling Construction		Added insulation	External Windo	ow Shading	(88Y95, Ver	andahs, pe	rgoles, awnings et	cj
Plasterboard		R3.5 to ceilings adjacent to roof space	All shade eleme	ints modelled as dra	in fi			
Roof Construction Colour		Added Insulation	Ceiling Penetra	itions	(downlights	oxhaust fa	ins. Ilues etc)	
Tile Any		Foil	No adjustment h	has been made for to	esses to insula	ion ansing	from ceiling penet	ations

BUSHFIRE PRONE LAND REFER TO BUSHFIRE ATTACHED BUSHFIRE REPORT FOR BAL AND CONSTRUCTION SCHEDULE

STORMWATER REFER TO ENGINEERS PLANS | REFER TO LANDSCAPE PLANS PREPARED BY FORUM

LANDSCAPING PREPARED BY MANSFIELD LANDSCAPE " Kim Gerrish

PROPOSED RESIDENTIAL DEVELOPMENT MRESS LOT 1 D.P. 1197128, NO. 15 DUNCAN CLOSE ELERMORE VALE.

		SSUE	COMMENTS	DATE
DATE	27 NOV 2019	26	REVISED DA FINAL REVISED DA	30-10-1
REF NO	19114	28 29	FINAL REVISED DA FOR COUNCIL FINAL ISSUE FOR COUNCIL	14-11-1





H5 OVERALL SITE LAYOUT

APPLICATION

DEVELOPMENT





DESIGNATED 16m² POS AREA



BUILDING

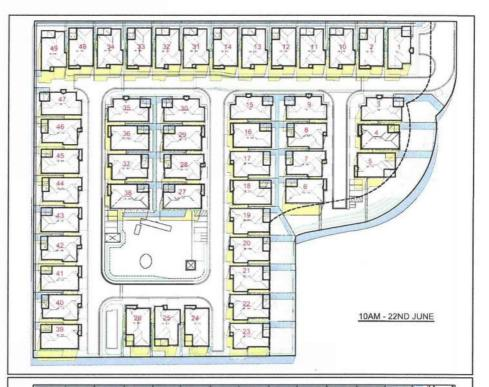


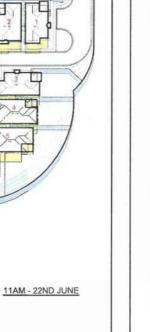
1800 HIGH BOUNDARY FENCE SHADOW



1500 INTERNAL FENCE & RETAINING SHADOW









44

43

42

41

46

44

×

35

36

38

 \times

45

43

42

40

RESERVAL NOTES: TO CONSTRUCT WITH THE CONSTRUCT OF THE CO PA TO C

BUSHFIRE PRONE LAND

19

23

19

20

22

23

25

28

E

図

27

REFER TO BUSHFIRE ATTACHED
BUSHFIRE REPORT FOR BAL AND
CONSTRUCTION SCHEDULE
REFER TO ENGINEERS PLANS
PREPARED BY FORUM
CONSTRUCTION


9AM - 22ND JUNE

LANDSCAPING REFER TO LANDSCAPE PLANS PREPARED BY MANSFIELD LANDSCAPE

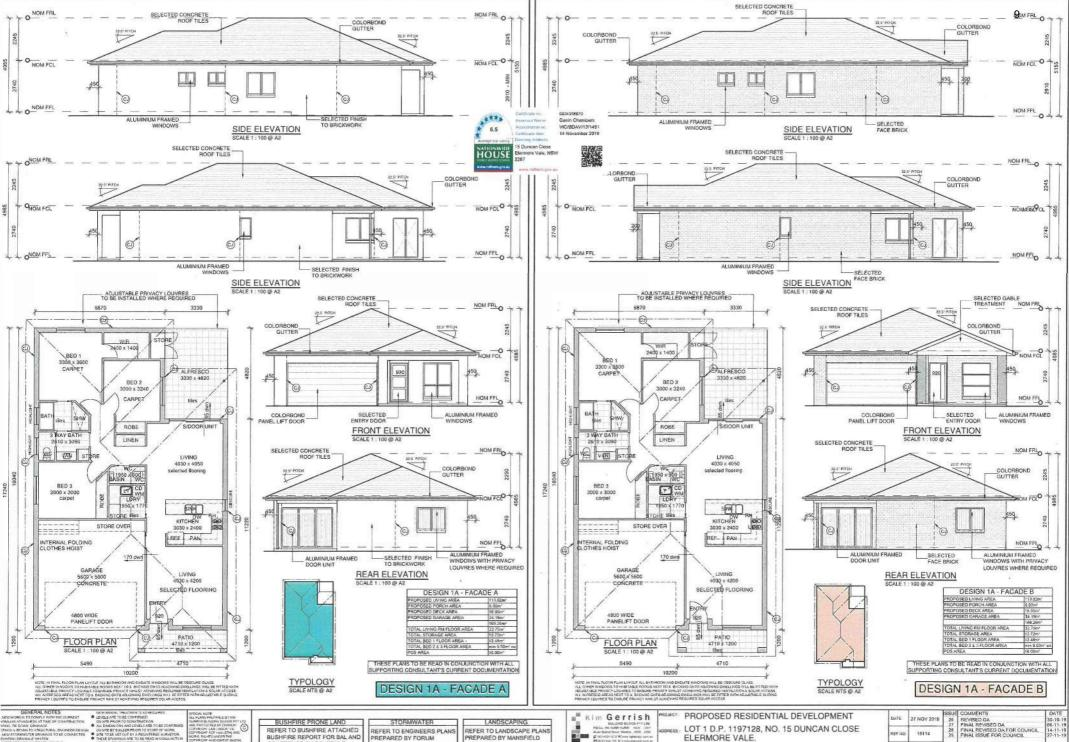


PROJECT: PROPOSED RESIDENTIAL DEVELOPMENT ADDRESS LOT 1 D.P. 1197128, NO. 15 DUNCAN CLOSE ELERMORE VALE.


	Transcon Communication	ISSUE	COMMENTS
DATE	27 NOV 2019	26 27	REVISED DA FINAL REVISED DA
REF NO:	19114	28 29	FINAL REVISED DA FOR COUNCIL FINAL ISSUE FOR COUNCIL



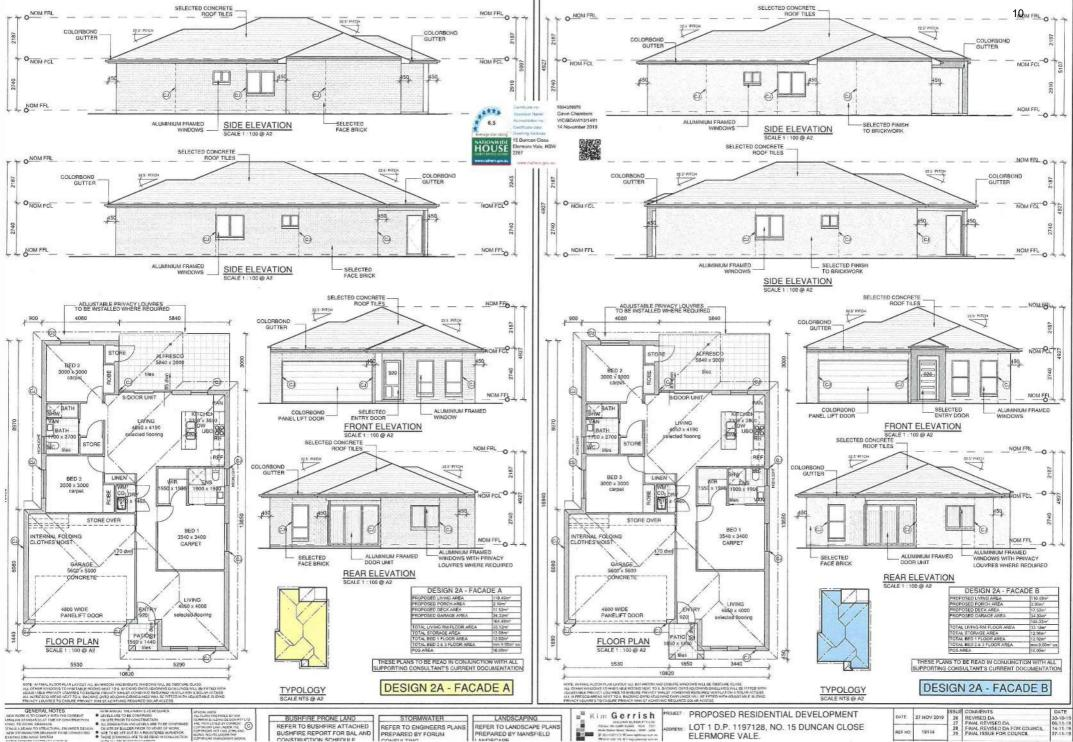


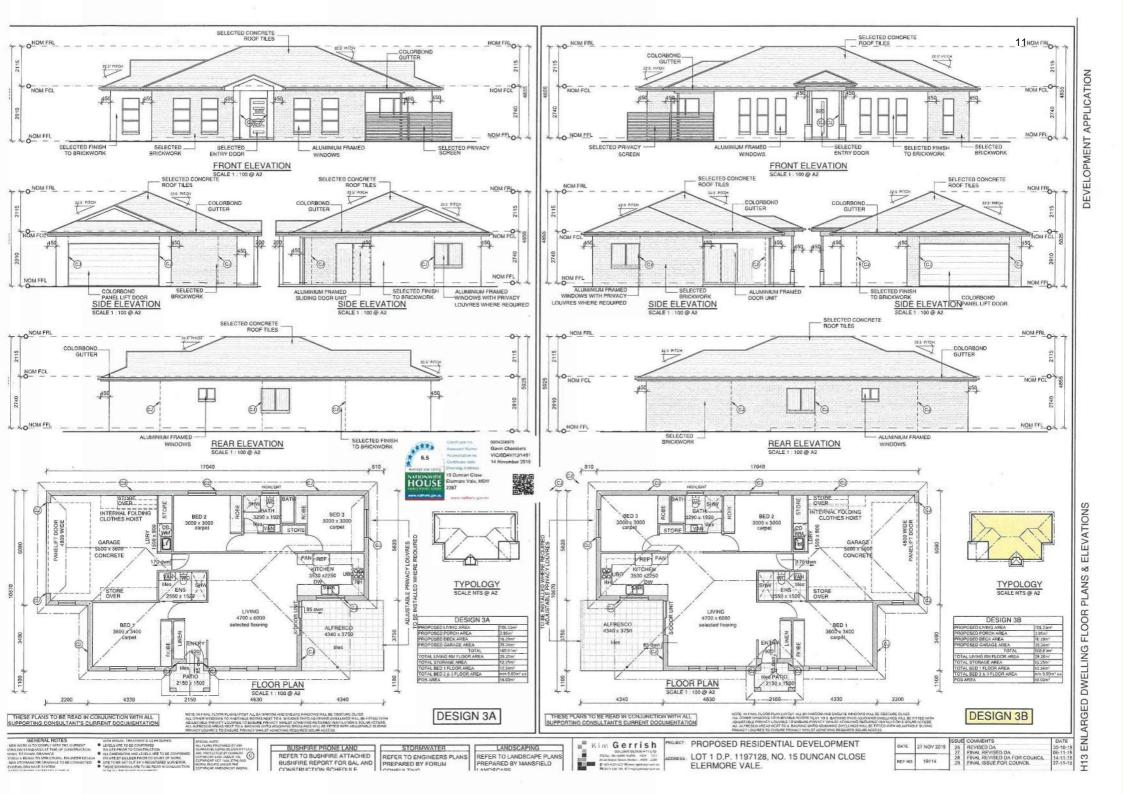


DWELLING FLOOR PLANS ENLARGED



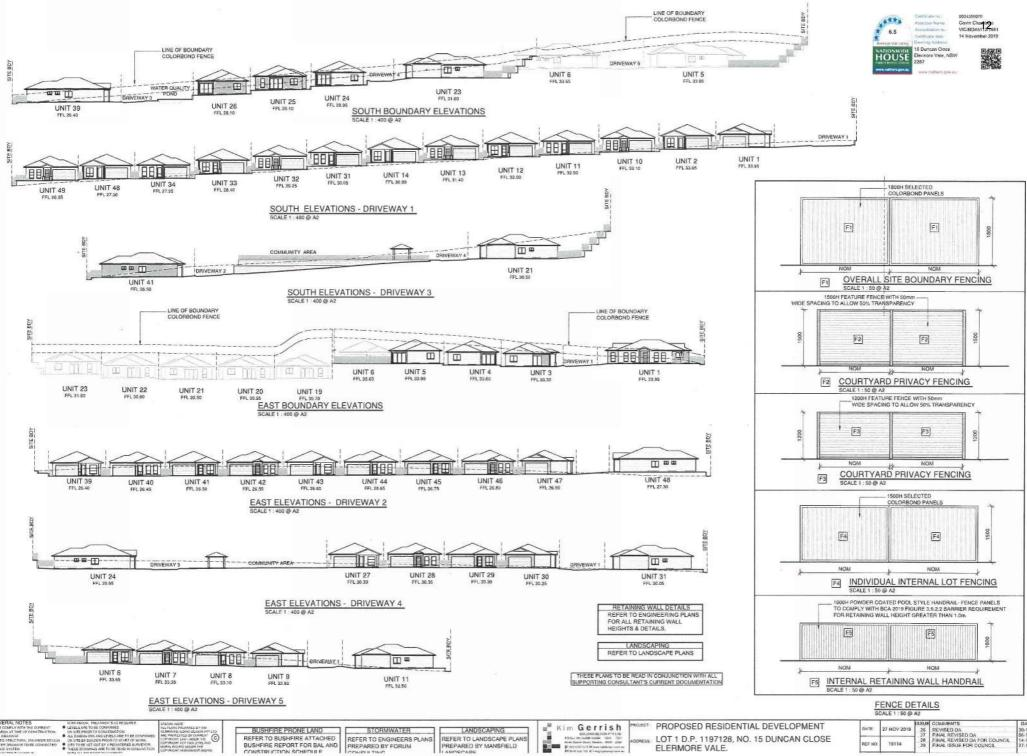














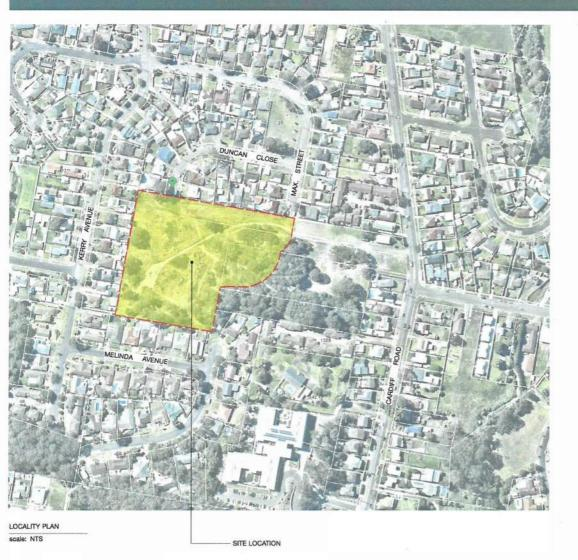
ELERMORE VALE.

REVISED DA
FINAL REVISED DA
FINAL REVISED DA FOR COUNCIL
FINAL ISSUE FOR COUNCIL

PROPOSED RESIDENTIAL DEVELOPMENT

LANDSCAPE DEVELOPMENT APPLICATION DOCUMENTATION (DA)

LOT 1 D.P. 1197128, 15 DUNCAN CLOSE, ELERMORE VALE



Sneet Name	Revision	Date
COVER SHEET	E	29/11/19
SITE ANALYSIS PLAN	E	29/11/19
SITE PHOTOGRAPHY	E	29/11/19
LANDSCAPE MASTER PLAN	E	29/11/19
LANDSCAPE DETAIL PLAN 1	E	29/11/19
LANDSCAPE DETAIL PLAN 2	E	29/11/19
LANDSCAPE PLAN-COMMUNAL AREA	E	29/11/19
SECTIONS	E	29/11/19
PLANTING PALETTE & SCHEDULE	E	29/11/19
	SITE ANALYSIS PLAN SITE PHOTOGRAPHY LANDSCAPE MASTER PLAN LANDSCAPE DETAIL PLAN 1 LANDSCAPE DETAIL PLAN 2 LANDSCAPE PLAN-COMMUNAL AREA SECTIONS	COVER SHEET E SITE ANALYSIS PLAN E SITE PHOTOGRAPHY E LANDSCAPE MASTER PLAN E LANDSCAPE DETAIL PLAN 1 E LANDSCAPE DETAIL PLAN 2 E LANDSCAPE PLAN-COMMUNAL AREA E SECTIONS E



STERLING PROPERTY GROUP

ENGINEER

No: DATE REVISION

PROPOSED RESIDENTIAL DEVELOPMENT





(3) Existing residential and trees.



(5) Existing bitumen access and weeds.



(7) Existing vegetation towards Duncan Avenue.



2 Existing vegetation towards Max Street.





6 Surrounding forest.



(8) Existing bitument access from Cardiff Road.



SITE MAP scale: NTS



4 Existing sign on fence surrounding heritage items.



DA SUBMISSION LOT 1 D.P. 1197128, 15 DUNCAN CLOSE, ELERMORE VALE N O T E: DRAWING PURPOSES FOR APPROVAL DNLY, NOT FOR CONSTRUCTION

No: DATE: REVISION:
A 13/1/19 DRAFTDA
B 18/1/19 FOR REVIEW
C 28/11/19 FOR DA SUBMISSION
E 28/11/19 FOR DA SUBMISSION
E 28/11/19 FOR DA SUBMISSION



moir

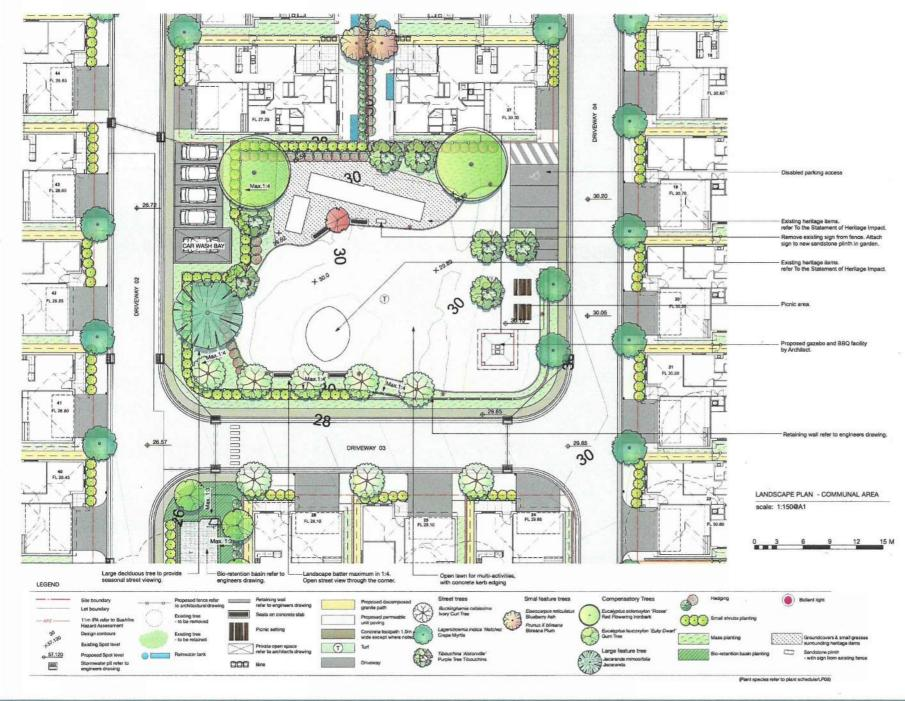
28/11/19 FOR DA SUBMISSION 29/11/19 FOR DA SUBMISSION

LOT 1 D.P. 1197128, 15 DUNCAN CLOSE, ELERMORE VALE N O T E: DRAWING PURPOSES FOR APPROVAL CIRLY, NOT FOR CONSTRUCTION



ORDINA DIMMIS AT Drawn By |] Onesset Sr | | Approves By | |

LP04 E





CLIENT: STERLING PROPERTY GROUP

hardbask) 000 # 12485 FC

ARCHITECT: KIM GERRISH BUILDING DESIGN ENGINEER: ADW JOHNSON No: DATE: REVISION:
A 19/1/19 DRAFTDA
B 18/1/19 FOR GA SUBMISSION
D 28/1/19 FOR DA SUBMISSION
E 29/1/16 FOR DA SUBMISSION

PROPOSED F

PROPOSED RESIDENTIAL DEVELOPMENT

DA SUBMISSION

LOT 1 D.P. 1197128, 15 DUNCAN CLOSE, ELERMORE VALE

N OT E:

ONAVING PUMPOSES FOR APPROVAL ONLY, NOT FOR CONSTRUCTION.



LANDSCAPE PLAN-COMMUNAL AREA SCALE: 1:150@A1 Project No. 1821

SCALE: 1:1

LP06 E



Tibouchina 'Alstonville Purple Tree Tibouchina



Buckinghamia celsissima Ivory Curl Tree



Jacaranda mimosifolia Jacaranda



Flancarous miculatus

Blueberry Ash

Prunus X blimana

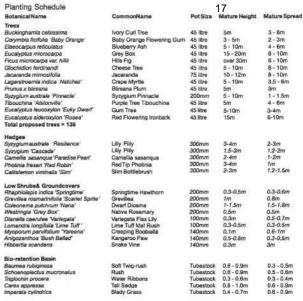
Blireana Plum



Eucalvotus sideroxvlon 'Rosea' Red Flowering Ironbark



Eucalyptus leucoxylon 'Euky Dwarf'



Code	Botanical Name	Common Name	Pot Size	Mature Height	Mature Spread
Low gras	ses & groundcovers around heritage	e item			
GRE bro	Grevillea 'Bronze Rambler'	Bronze Rambier Grevillea	Tubestock	0.0 - 0.3m	3 - 4m
PEN alo	Pannisatum alopecuroides 'Nafray'	Fountain Grass	Tubestock	0.9 - 1.5m	0.6 - 0.9m
POA esk	Poa labillardleri 'Eskdale'	Tussock Grass	Tubestock	0.4 - 0.6m	0.3 - 0.5m
THE aus	Themeda australis	Kangaroo Grass	Tubestock	0.4 - 0.7m	0.3 - 0.5m

HEDGES



Syzygium australe 'Resilience Lilly Pilly



Syzygium 'Cascade Lilly Pilly



Camellia sasanqua 'Paradise Pearl' Camellia sasangua



Photinia fraseri 'Red Robin' Red Tip Photinia



Callistemon viminalis 'Slim' Slim Bottlebrush

Syzygium australe "Pinnacle" Syzygium Pinnacle

LOW SHRUBS & GROUNDCOVERS



Rhaphiolegis Indica 'Springtime'



Grevillea rosmarnifolia 'Scarlet Sprite' Grevillea



Coleonema pulchrum 'Nana' Dwarf Diosma



Westringia 'Grey Box' Native Rosemary



Acmena smithii 'Allyn Magic Lilly Pilly 'Allyn Magic'



Grevillea 'Bronze Rambler Bronze Rambier Grevillea



Pennisetum alopecuroides 'Natray' Fountain Grass



Poa labillardieri 'Eskdale' Tussock Grass



BIO-RETENTION BASIN



Lime Tuff Mat Rush



Myoporum parvifolium 'Yareena' Creeping Boobialla



Dianella caerulea 'Variegata Variegata Flax Lily



Anigozanthos 'Bush Ballad' Kangaroo Paw



Hibbertia scandens Snake Vine



Soft Twig-rush



Tall Sedge



Trigliochin procera Water Ribbons



Imperata cylindrica Blady Grass



Schoenoplectus mucronatus

1821



CLIENT STERLING PROPERTY GROUP

ARCHITECT KIM GERRISH BUILDING DESIGN

ENGINEER ADW JOHNSON

No. DATE REVISION: 13/1/19 DRAFT DA 16/1/19 FOR REVIEW

28/11/19 FOR DA SUBMISSION

BY: PROJECT TITLE

PROPOSED	RESIDENTIAL	DEVELOPMENT
DA STIBMISSION		

LOT 1 D.P. 1197128, 15 DUNCAN CLOSE, ELERMORE VAL
N O T E: DRAWING PURPOSES FOR APPROVAL ONLY, NOT FOR CONSTRUCTION.

182
Drawing No. Ray
LP08 E
LI OO L

ATTACHMENTS DISTRIBUTED UNDER SEPARATE COVER

DAC 15/09/2020 - DA2018/01331 - 15 DUNCAN CLOSE, ELERMORE VALE - STAGED DEVELOPMENT - RESIDENTIAL - MULTI DWELLING HOUSING (49 DWELLINGS) AND 50 LOT COMMUNITY TITLE SUBDIVISION

ITEM-35 Attachment B: Draft Schedule of Conditions

DRAFT SCHEDULE OF CONDITIONS



Application No: DA2018/01331

Land: Lot 1 DP 1197128

Property Address: 15 Duncan Close Elermore Vale NSW 2287

Proposed Development: Staged Development - Residential - multi dwelling housing

(49 dwellings) and 50 lot Community Title subdivision.

SCHEDULE 1

PART A - COMMON CONDITIONS APPLYING TO BOTH STAGES 1, 2,3 and 4

(Note: Refer to Part B of this Consent for additional conditions applying to Stage 1 and refer to Part C of this Consent for additional conditions applying to Stage 2 and to Part D of this Consent for additional conditions applying to Stage 3.)

APPROVED DOCUMENTATION AND ADMINISTRATIVE CONDITIONS

1. The development is to be implemented in accordance with the plans and supporting documents set out in the following table except where modified by any conditions of this consent.

Plan No / Supporting Document	Reference /	Prepared	Dated
	Version	by	
Staging Plan	19114 SH3	Kim Gerrish	27/11/2019
Overall Dwelling Typologies & Landscape	19114 SH4	Kim Gerrish	27/11/2019
Areas			
Overall Site Layout	19114 SH5	Kim Gerrish	27/11/2019
Overall Dwelling Floor Plans	19114 SH6	Kim Gerrish	27/11/2019
Enlarged Dwelling Floor Plans & Elevations	19114 SH9	Kim Gerrish	27/11/2019
Enlarged Dwelling Floor Plans & Elevations	19114 SH10	Kim Gerrish	27/11/2019
Enlarged Dwelling Floor Plans & Elevations	19114 SH11	Kim Gerrish	27/11/2019
Enlarged Dwelling Floor Plans & Elevations	19114 SH12	Kim Gerrish	27/11/2019
Enlarged Dwelling Floor Plans & Elevations	19114 SH13	Kim Gerrish	27/11/2019
Boundary – Internal Driveway Elevations &	19114 SH14	Kim Gerrish	27/11/2019
BBQ Detail			
Boundary – Internal Driveway Elevations &	19114 SH15	Kim Gerrish	27/11/2019
Fence Details			
Site Cross Sections - Visual Privacy Details	19114 SH16	Kim Gerrish	27/11/2019
& Typical Building Sections			
Site Analysis Plan	LP01 Rev. E	Moir	29/11/2019
		Landscape	
		Architects	
Landscape Master Plan	LP03 Rev. E	Moir	29/11/2019
		Landscape	
		Architects	

Landscape Detail Plan 1	LP04 Rev. E	Moir	29/11/2019
·		Landscape	
		Architects	
Landscape Detail Plan 2	LP05 Rev. E	Moir	29/11/2019
·		Landscape	
		Architects	
Landscape Plan - Communal Area	LP06 Rev. E	Moir	29/11/2019
		Landscape	
		Architects	
Sections	LP07 Rev. E	Moir	29/11/2019
		Landscape	
		Architects	
Planting Palette & Schedule	LP08 Rev. E	Moir	29/11/2019
		Landscape	
		Architects	
Overall Site Plan	36009 – CENG –	ADW	08/07/2020
	002 Rev. E	Johnson	
Detail Plan	36009 – CENG –	ADW	08/07/2020
	101 – Rev. E	Johnson	
Retaining Wall Height Plan	36009 – CENG –	ADW	08/07/2020
	111 – Rev. E	Johnson	
Typical Cross Sections, Retaining Wall &	36009 – CENG –	ADW	08/07/2020
Bioretention Details	201 – Rev. E	Johnson	
Driveway Longitudinal Sections: MC01 &	36009 – CENG –	ADW	08/07/2020
MC02	221 – Rev. E	Johnson	
Driveway Longitudinal Sections: MC03,	36009 – CENG –	ADW	08/07/2020
MC04 & MC05	222 – Rev. E	Johnson	
Max Street End of Road Treatment General	36009 – CENG –	ADW	08/07/2020
Arrangement	353 – Rev. E	Johnson	
Max Street End of Road Treatment Vehicle	36009 – CENG –	ADW	08/07/2020
Turning Movements	354 – Rev. E	Johnson	
Internal Turning Movement Plan	36009 – CENG –	ADW	08/07/2020
	355 – Rev. E	Johnson	
Stormwater Plan	36009 – CENG –	ADW	08/07/2020
	401 – Rev. E	Johnson	
Site Sections – Nerigai Close Upstream	36009 – CENG –	ADW	
Catchment	421 – Rev. E	Johnson	
Site Regrade Plan		ADW	08/07/2020
	501 – Rev. E	Johnson	
Sediment & Sediment Control Plan	36009 – CENG –	ADW	08/07/2020
	801 Rev. E	Johnson	
Sediment & Erosion Control Details & Notes	36009 – CENG –	ADW	08/07/2020
	802 – Rev. E	Johnson	
Footpath Connectivity Plan	36009 - PSK -	ADW	08/07/2020
	001-A – Ver. A	Johnson	

In the event of any inconsistency between conditions of this development consent and the plans/supporting documents referred to above, the conditions of this development consent prevail.

2. A total monetary contribution of \$105,680.65 is to be paid to the City of Newcastle, pursuant to Section 7.12 of the *Environmental Planning and Assessment Act 1979*,

such contribution to be payable prior to the issue of the first occupation certificate in respect of the proposed development.

The payment deferral arrangements enabling payment prior to the issue of the first occupation certificate applies from the 8th July 2020 to the 25 September 2020, when the COVID-19 prescribed period ends. The payment deferral arrangements cease to apply if a construction certificate has not been issued for the development by 25 September 2022.

Note:

- i) This condition is imposed in accordance with the provisions of the City of Newcastle's Section 7.12 Newcastle Local Infrastructure Contributions Plan 2019.
- ii) The City of Newcastle's Section 7.12 Newcastle Local Infrastructure Contributions Plan 2019 permits deferred or periodic payment of levies in certain circumstances. A formal modification of this condition will be required to enter into a deferred or periodic payment arrangement.
- iii) Certifiers are required to obtain documentation from City of Newcastle confirming the payment of infrastructure contributions prior to the issuing of an occupation certificate.
- iv) The amount of contribution payable under this condition has been calculated on the basis of the current rate as at the date of consent and is based on the most recent quarterly Consumer Price Index (CPI) release made available by the Australian Bureau of Statistics (ABS). The CPI index rate is expected to rise at regular intervals and therefore the actual contribution payable is indexed and recalculated at the CPI rate applicable on the day of payment.

CPI quarterly figures are released by the ABS on a date after the indexation quarter and, as a guide, these approximate dates are as follows:

Indexation quarters	Approximate release date
September	Late October
December	Late January
March	Late April
June	Late July

Any party intending to act on this consent should contact City of Newcastle's Customer Enquiry Centre for determination of the indexed amount of contribution on the date of payment.

- 3. The following General Terms of Approval from state authorities must be complied with prior to, during, and at the completion of the development.
 - 1. [NSW Rural Fire Service, D18/8364, 7 June 2019]
 - 2. [Subsidence Advisory NSW, TBA17-43300N1 & TSUB17-03617N1, 16 May 2019]

A copy of the General Terms of Approval is attached to this determination notice.

The development is to be carried out in 3 stages being;

Stage 1:

- i) Creation of one Community Association Lot (proposed Lot 1).
- ii) Creation of three Development lots (proposed Lots 2 to 4).

- iii) Construction of civil works, provision of services, internal driveway network and landscaping required for the first construction phase of the proposed development; and
- iv) Construction of 12 single-storey, three-bedroom, double garage dwelling houses, located on proposed Lot 2.

Stage 2:

- i) Subdivision of proposed Lot 2 into 12 residential lots (Lots 5 to 16).
- ii) Construction of civil works, provision of services, internal driveway network and landscaping required for second construction phase of the proposed development; and
- iii) Construction of 20 single-storey, three-bedroom, double garage dwelling houses located on Lot 3.

Stage 3:

- i) Subdivision of proposed Lot 3 into 20 residential lots (Lots 17 to 36).
- ii) Construction of civil works, provision of services, internal driveway network and landscaping required for third construction phase of the proposed development; and
- iii) Construction of 17 single-storey, three-bedroom, double garage dwelling houses located on Lots 4.

Stage 4:

i) Subdivision of proposed Lot 4 into 17 residential lots (Lots 37 to 53). The proposed residential lot areas range from 239.3m² to 301.8m².

CONDITIONS TO BE SATISFIED PRIOR TO THE ISSUE OF A CONSTRUCTION CERTIFICATE FOR STAGES 1,2, 3 AND 4

- 5. On-site parking accommodation is to be provided for a minimum of ten visitor car parking spaces in addition to one car parking space, six motorbike spaces, five visitor bicycle spaces (Class 3) and one bicycle space per dwelling house and such be set out generally in accordance with the minimum parking layout standards indicated in Element 7.03 'Traffic, Parking and Access' of Council's adopted Newcastle Development Control Plan 2012. Full details are to be included in documentation for a Construction Certificate application.
- 6. The car parking and vehicular access is to be designed to comply with AS/NZS 2890.1:2004 Parking facilities Off-street car parking and AS/NZS 2890.6:2009 Parking facilities Off-street parking for people with disabilities. Full details are to be included in documentation for aby Construction Certificate application for stages 1,2 and 3.
- 7. The applicant is to comply with all requirements of the Hunter Water Corporation regarding the connection of water supply and sewerage services, including the payment of any required cash contribution towards necessary amplification of service mains in the locality as a result of the increased intensity of land use proposed. A copy of the Corporation's compliance certificate (refer Section 50 *Hunter Water Act* 1991) is to be included in documentation for any Construction Certificate application.
- 8. Facilities are to be provided within the proposed individual private courtyards, or in another screened location, for the storage of garbage. Full details are to be included in documentation for any Construction Certificate application for stages 1,2 and 3.
- 9. A separate application is to be lodged and consent obtained from the City of Newcastle for all works within the road reserve pursuant to Section 138 of the Roads Act 1993. The consent is to be obtained, or other satisfactory arrangements confirmed in writing from the City of Newcastle, before the issue of any Construction Certificate.

- 10. The visitor parking bays for all stages are to be constructed in paving bricks or in an alternative paving material that contrasts in colour and texture with that used in the construction of the driveway. Details are to be included in documentation for any Construction Certificate application for stages 1,2 and 3.
- 11. All proposed driveways, parking bays, loading bays and vehicular turning areas for all stages are to be constructed with a basecourse of adequate depth to suit design traffic (being a City of Newcastle HRV waste truck approx. 23 tonnes), being sealed with either bitumen seal, asphaltic concrete, concrete or interlocking pavers and being properly maintained. Full details are to be included in documentation for any Construction Certificate application for stages 1,2 and 3.
- 12. A Suitable traffic management device in the form of give way to pedestrian sign, line markings and safety and speed signs are to be installed in an appropriate location within the site. Opposing traffic flows on internal roads are to be separated by provision of appropriate safety barriers or line marking. such device to be constructed in accordance with AS/NZS 2890.1:2004 Parking facilities Off-street car parking. Full details are to be included in documentation for any Construction Certificate application for stages 1,2 and 3.
- 13. Letterboxes, landscaping and any other obstructions to visibility are to be kept clear of or limited in height to 1.2m in the 2 metre by 2.5 metre splay within the property boundary each side of the driveway entrance in accordance with AS/NZS 2890.1:2004:Parking facilities Off-street car parking. Full details are to be included in documentation for any Construction Certificate application for stages 1,2 and 3.
- 14. All new impervious surfaces, including driveways and paved areas are to be drained to the nominated discharge controls, full details are to be included in documentation for any Construction Certificate application for stages 1,2 and 3.
- 15. A structural engineer is to determine the location and depth of the proposed underground tank and the On-Site Detention tank and certify that it will not adversely affect any building foundation footings or slabs when the tank is empty. Stormwater Management Plan is to be designed in accordance with current NDCP Section 7.06 Stormwater Management and The City of Newcastle's Stormwater and Water Efficiency Technical Manual. Full details are to be included with documentation for any construction certificate for stages 1,2 and 3.
- 16. All onsite stormwater retention/detention and water quality treatment systems are to be individually identified and sign posted in accordance with Council's Stormwater and Water Efficiency for Development Technical Manual (Updated 2013). Full details are to be included in documentation for any Construction Certificate application for stages 1,2 and 3.
- 17. Suitable overland flowpath/floodways are to be provided within the site, as outlined in the Engineering details and calculations submitted in support of the Development Application, sufficient to allow floodwaters to pass freely through the site. Plans indicating full details of the required floodways and the design of such are to be included in documentation for any Construction Certificate application for stages 1,2 and 3.
- 18. Erosion and sediment control measures are to be implemented for all stages prior to the commencement of works and maintained during the period of construction in accordance with the details set out on an Erosion and Sediment Control Plan that is to be submitted for approval with any Construction Certificate application for stages 1,2 and 3. The Erosion and Sediment Control Plan shall satisfy the requirements of Managing Urban Stormwater: Soils and Construction 4th Edition Vol. 1 (the "Blue Book") published by Landcom, 2004 and Newcastle City Council's Technical Manual: Stormwater and Water Efficiency for Development 2013. Controls are not to be

removed until the site is stable with all bare areas supporting an established vegetative cover.

- 19. The proposed lighting including the proposed internal road lighting of the premises is to be designed, positioned, and installed, including appropriate shielding and orientation of the lighting fixture, as to not give rise to obtrusive light, interfere with traffic safety or detract from the amenity of surrounding properties in accordance with Australian Standard AS 4282: 1997 Control of the obtrusive effects of outdoor lighting and should be designed to at least achieve Pedestrian P4 lighting design criteira. Full details are to be included in the documentation for any Construction Certificate application for stages 1,2 and 3.
- 20. The Developer designing and constructing the following works in connection with the proposed development within the Duncan Close, Max St, Cardiff Rd and Kerry Av public road reserve, adjacent to the site, at no cost to Council and in accordance with Council's guidelines and design specifications:

Duncan Close

Provision of a turning area at the end of Duncan Cl and associated civil, traffic and road works generally as per concept civil plan Dwg No's CENG-351 & 352 Rev E dated 08/07/2020 generally as follows:

- a) Provision of new kerb and gutter, footpath associated road works
- b) Drainage works as required
- c) Provision of parking and traffic signs
- d) Provide new pedestrian ramps to the intersection of Max St and Duncan Cl
- e) Make good any damages to adjoining properties and/or from impacts due to the proposed turning area

Max Street

Provision of a turning area at the end of Max Street and associated civil, traffic and road works generally as per concept civil plan Dwg No's CENG-353 & 354 Rev E dated 08/07/2020 generally as follows:

- a) Indicate the area required for future road dedication
- b) Detailed design of Works within the City of Newcastle Parks Land at 122 Cardiff Rd including road pavement design, footpath connections and associated works
- c) Detailed design of any works within Max St road reserve
- d) Detailed design of driveway access for the development

Cardiff Road

Provision of new footpath connections generally as per concept civil plan Dwg No. 36009-PSK-001-A including the following:

- a) Bus Stop upgrade to current standards and DDA requirements and associated works including provision of parking signs
- b) Connection of footpath through to City of Newcastle existing property at 122 Cardiff Rd
- c) Associated road and streetscape works

Kerry Avenue

Provision of new footpath connections generally as per concept civil plan Dwg No. 36009-PSK-001-A including the following:

- a) Connection of footpath through to Kerry Avenue
- b) Provide new footpath along Kerry Av to Connect the existing footpath on Kerry Av to the intersection of Melinda Av
- c) Associated road and streetscape works

d) Stormwater connection and associated works

Engineering design plans and specifications for the works being undertaken within the public road reserve are required to be prepared by a suitably qualified practising civil engineer with experience and competence in the related field and submitted to Council for approval pursuant to Section 138 of the *Roads Act 1993 (NSW)*. The consent must be obtained, or other satisfactory arrangements confirmed in writing from Council, before the issue of any Construction Certificate for stages 1,2 and 3.

21. The Developer designing and constructing the following works in connection with the proposed development at Max St and City of Newcastle owned properties at 122 Cardiff Rd, Elermore Vale and 39A Kerry Av, Elermore Vale within the site and adjacent to the site, at no cost to Council and in accordance with Council's guidelines and design specifications:

Max Street

Provision of a turning area at the end of Max Street and associated civil, traffic and road works generally as per concept civil plan Dwg No's CENG-353 & 354 Rev E dated 08/07/2020 generally as follows:

- a) Indicate the area required for future road dedication
- b) Detailed design of Works within the City of Newcastle Parks Land at 122 Cardiff Rd including road pavement design, footpath connections and associated works
- c) Detailed design of any works within Max St road reserve
- d) Detailed design of driveway access for the development

122 Cardiff Road

Provision of new footpath connections generally as per concept civil plan Dwg No. 36009-PSK-001-A including the following:

- a) Footpath connection between Max St and Cardiff Rd through the City of Newcastle existing property at 122 Cardiff Rd. Footpath to be designed as shared path.
- b) Associated civil and park works

Kerry Avenue

Provision of new footpath connections generally as per concept civil plan Dwg No. 36009-PSK-001-A including the following:

- a) Connection of footpath through to Kerry Avenue through the City of Newcastle existing property at 39A Kerry Av. Footpath to be designed as shared path.
- b) Associated road and streetscape works

Engineering design plans and specifications for the works being undertaken within the City of Newcastle owned properties and within the development site are required to be prepared by a suitably qualified practising civil engineer with experience and competence in the related field and submitted to Council for approval. The consent must be obtained, or other satisfactory arrangements confirmed in writing from Council, before the issue of any Construction Certificate for stages 1,2 and 3.

22. Council's Information Technology team are to be contacted to providing house numbering for the development. The agreed house numbers are to be provided with the documentation for any Construction Certificate for stages 1,2 and 3. The Information Technology team can be contacted on +61 2 4974 2617.

CONDITIONS TO BE SATISFIED PRIOR TO THE COMMENCEMENT OF WORK AND DURING THE CONSTRUCTION PHASE FOR STAGES 1,2, 3 AND 4

- 23. The acoustic performance of all mechanical plant and equipment associated with the building being assessed by an appropriately qualified acoustic consultant prior to the issue of any required Construction Certificate. Appropriate acoustic treatment as recommended by the acoustic consultant being designed prior to the issue of any Construction Certificate for stages 1,2 and 3. Written certification from an appropriately qualified acoustic consultant being submitted to the Principal Certifying Authority prior to issue of any Occupation Certificate for stages 1,2 and 3 confirming that noise from all mechanical plant and equipment achieves the required acoustic attenuation to comply with the conditions of consent and the requirements of the Protection of the Environment Operations Act 1997.
- 24. Any alteration to natural surface levels on the site is to be undertaken in such a manner as to ensure that there is no increase in surface water runoff to adjoining properties or that runoff is impounded on adjoining properties, as a result of the development.
- 25. All vehicles used in connection with the development (including personal vehicles) are to be parked on the subject site only.
- 26. City of Newcastle's 'Prevent Pollution' sign is to be erected and maintained in a conspicuous location on or adjacent to the property boundary, so it is clearly visible to the public, or at other locations on the site as otherwise directed by the City of Newcastle, for the duration of demolition and construction work.
 - The sign can be obtained by presenting your development application receipt at City of Newcastle's Customer Enquiry Centre, Wallsend Library or the Master Builders Association Newcastle.
- 27. Any excavated material to be removed from the site in stages 1,2 or 3 is to be assessed and classified in accordance with the NSW Environment Protection Authority's 'Waste Classification Guidelines Part 1: Classifying Waste' and be transported and disposed of in accordance with the provisions of the Protection Of The Environment Operations Act 1997 and the Protection Of The Environment (Waste) Regulation 2014.
- 28. Erosion and sediment control measures are to be implemented prior to the commencement of works for all stages and be maintained during the period of construction in accordance with the details set out on the Erosion and Sediment Control Plan submitted with the application, and with the below requirements:
- a) Control over discharge of stormwater and containment of run-off and pollutants leaving the site is to be undertaken through the installation of erosion control devices such as catch drains, energy dissipaters, level spreaders and sediment control devices such as hay bale barriers, filter fences, filter dams and sediment basins and controls are not to be removed until the site is stable with all bare areas supporting an established vegetative cover; and
- b) Erosion and sediment control measures are to be designed in accordance with the requirements of the *Managing Urban Stormwater: Soils and Construction 4th Edition Vol. 1* (the 'Blue Book') published by Landcom, 2004.
- 29. The removal of any hollow-bearing tree on site is to be supervised by a qualified ecologist in accordance with the recommendations contained in the report Ecological Due Diligence prepared by RPS, dated 3 October 2014.
- 30. The person having the benefit of the consent, must notify any contractors and persons involved in undertaking subsurface disturbance works, that it is an offence

under Section 86 of the National Parks and Wildlife Act 1974 to harm or desecrate an Aboriginal object unless that harm or desecration is subject of an approved Aboriginal Heritage Impact Permit (AHIP).

During construction works for all stages, should any Aboriginal relics be discovered then all excavations or disturbance to the area shall cease immediately and the NSW Biodiversity Conservation Division (BCD), shall be informed in accordance with Section 89A of the National Parks and Wildlife Act 1974.

Note: All necessary approvals from the NSW Biodiversity Conservation Division (BCD) shall be obtained and a copy provided to Council prior to works recommencing.

31. Toilet facilities are to be available or provided at the work site before works begin and be maintained until the works are completed, at a ratio of one toilet plus one additional toilet for every 20 persons employed at the site.

Each toilet is to:

- a) Be a standard flushing toilet connected to a public sewer, or
- b) Have an on-site effluent disposal system approved under the *Local Government Act* 1993, or
- c) Be a temporary chemical closet approved under the Local Government Act 1993.
- 32. A rigid and durable sign is to be erected on any site on which building work, subdivision work or demolition work is being carried out, before the commencement of the work:
 - a) showing the name, address and telephone number of the Principal Certifier for building work and subdivision work, and
 - b) showing the name, address and telephone number of the Principal Contractor for any building work and also including a telephone number on which the Principal Contractor may be contacted at any time for business purposes, and
 - c) stating that unauthorised entry to the work site is prohibited, and
 - d) being erected in a prominent position that can be read easily by anyone in any public road or other public place adjacent to the site.

Any such sign is to be maintained while the building work, subdivision work or demolition work is being carried out.

- 33. Certification is to be prepared by a Registered Surveyor and submitted to the Principal Certifying Authority at all stages of construction indicated:
 - a) On completion of ground floor construction, confirming that the floor levels are in accordance with the approved levels.
 - b) On completion of each subsequent floor level, confirming that the floor levels are in accordance with the approved levels.
 - c) When the roof has been completed, confirming that the building does not exceed the approved levels.
- 34. All building work is to be carried out in accordance with the provisions of the National Construction Code.
- 35. In the case of residential building work for which the *Home Building Act 1989* requires there to be a contract of insurance in force, such a contract of insurance is to be in force before any building work authorised to be carried out by this consent

commences.

- 36. All excavations and backfilling are to be executed safely and excavations are to be properly guarded and protected to prevent them from being dangerous to life and property.
- 37. If the soil conditions require it, retaining walls associated with the erection or demolition of a building or other approved methods of preventing movement of the soil are to be provided.
- 38. All building materials, plant and equipment is to be placed on the site of the development, to ensure that pedestrian and vehicular access in public places is not restricted.
- 39. All roof and surface waters are to be conveyed to the street gutter by way of a sealed pipe system, extending through the footway to City of Newcastle requirements, in accordance with Element 7.06 'Stormwater' of Newcastle Development Control Plan 2012.
- 40. The proposed visitor parking bays for all stages are to be clearly indicated by means of signs and/or pavement markings.
- 41. Construction/demolition work that generates noise that is audible at residential premises is to be restricted to the following times:
 - Monday to Friday, 7:00 am to 6:00 pm and
 - Saturday, 8:00 am to 1:00 pm.

No noise from construction/demolition work is to be generated on Sundays or public holidays.

- 42. Erosion and sediment control measures are to be implemented prior to the commencement of works and maintained during the period of demolition and/or construction in accordance with the requirements of Managing Urban Stormwater: Soils and Construction 4th Edition Vol. 1 (the 'Blue Book') published by Landcom, 2004. Controls are not to be removed until the site is stable with all bare areas supporting an established vegetative cover.
- 43. Where the proposed development involves the destruction or disturbance of any survey monuments, those monuments affected are to be relocated, at no cost to the City of Newcastle, by a Surveyor registered under the Surveying and Spatial Information Act 2002.
- 44. All public trees that are required to be retained are to be protected in accordance with the City of Newcastle *Urban Forest Technical Manual*, Part B *Public Trees*.

The tree protection fencing is to remain in place and be maintained until all works have been completed, with no waste materials, washouts, equipment or machinery to be stored within the fenced area.

- 45. The Construction Traffic Management Plan is to be prepared by a Roads & Traffic Authority accredited person with a Design and Audit Traffic Control Plans Certificate in accordance with Australian Standard 1742.3 2002. The plan is to ensure the provision for safe, continuous movement of traffic and pedestrians within the road reserve.
- 46. If archaeological deposits or relics not considered in the supporting documents for this consent are discovered, work must cease in the affected area(s) and the Heritage Council of NSW notified. Additional assessment and approval may be required prior to

works continuing in the affected area(s) based on the nature of the discovery.

Note: The Heritage Council of NSW can be contacted on 02 9873 8500 or heritagemailbox@environment.nsw.au. A 'relic' is any deposit, object or material evidence that relates to the settlement of New South Wales, not being Aboriginal settlement, and is of State or local significance. It is an offence under the provisions of the Heritage Act 1977 (NSW) for a person to disturb or excavate any land on which the person has discovered a relic except in accordance with a gazetted exemption or an excavation permit issued by the Heritage Council of NSW.

CONDITIONS TO BE SATISFIED PRIOR TO THE ISSUE OF AN OCCUPATION CERTIFICATE, A SUBDIVISION CERTIFICATE OR A STRATA CERTIFICATE FOR STAGES 1,2,3 AND 4

- 47. The approved interpretation works proposed within the Interpretation Plan are to be completed prior to the issue of any Occupation Certificate for stages 1,2 and 3.
- 48. All commitments listed in the relevant BASIX certificate for the development are to be satisfactorily completed prior to the issue of any Occupation Certificate for stages 1,2 and 3. Should there be any changes to the specifications of the dwelling that have implications for compliance with the approved certificate, except where restricted or excluded by any other condition of consent, an amended BASIX Certificate can be relied upon as having complied with this condition. A copy of any amended BASIX Certificate is to be provided to the City of Newcastle with Occupation Certificate documentation.
- 49. All public footways, footpaving, kerbs, gutters and road pavement damaged during the works are to be immediately repaired following the damage, to a condition that provides for safe use by pedestrians and vehicles. Full restoration of the damage is to be carried out to City of Newcastle's satisfaction prior to the completion of demolition work or prior to the issue of any Occupation Certificate in respect of development involving building work.
- 50. All works within the road reserve required by this consent are to be completed prior to the issue of a Occupation Certificate.
- 51. A copy of the stormwater drainage design plans approved with the Construction Certificate with 'work as executed' levels indicated, are to be submitted to the Principal Certifier and to the City of Newcastle prior to the issue of an Occupation Certificate. The plans are to be prepared by a Practising Professional Engineer or Registered Surveyor experienced in the design of stormwater drainage systems.
- 52. A Landscape Practical Completion Report is to be submitted to the Principal Certifier prior to the issue of an Occupation Certificate. The report is to verify that all landscape works have been carried out in accordance with the comprehensive landscape design plan and specifications that were required to be included in documentation for a Construction Certificate application and is to verify that an effective maintenance program has been commenced.
- 53. The premises are to be identified by the provision of house and street numbers on the building exterior and mailbox, respectively, such that they are clearly visible from the road frontage.

The minimum numeral heights are to be:

- a) Exterior of the building = 75mm and
- b) Group mailbox street number = 150mm house number = 50mm

- 54. All works within the road reserve required by this consent are to be completed prior to the issue of a Final Occupation Certificate for Stage 1.
- 55. All works within the City of Newcastle owned properties at 122 Cardiff Rd, Elermore Vale and 39A Kerry Rd, Elermore Vale required by this consent are to be completed to Newcastle City Council satisfaction prior to the issue of any Final Occupation Certificate for Stage 1.
- 56. Any redundant existing vehicular crossing is to be removed at no cost to Council. The road reserve and kerb being restored to, Council's satisfaction, to match the existing infrastructure. Works are to be completed prior to the issuing of any Final Occupation Certificate for stages 1,2 and 3.

Note: All associated survey and legal work is to be undertaken by the Developer at the Developers expense. The land is to be dedicated to Council as a Road Reserve at no cost to Council.

- 57. A Maintenance Manual for all water quality devices is be prepared in accordance with Council's Stormwater and Water Efficiency for Development Technical Manual (Updated 2013). The Maintenance Manual is to address maintenance issues concerning the water quality devices including routine monitoring and regular maintenance and be kept on site at all times. Establishment and maintenance of the water quality devices in accordance with the Maintenance Manual prepared by the applicant is to be completed prior to occupation of all stages of this site for the intended use.
- 58. An appropriate notation is to be placed on the plan of subdivision and an instrument under Section 88B of the Conveyancing Act 1919 (NSW) being submitted to Council setting out the terms of easements as required by this consent, including an easement providing public pedestrian access over the open space area at 122 Cardiff Road linking the site to Cardiff Road generally in the location identified on 36009 PSK 001-A Ver. A dated 8 July 2020. Council in addition to the owner of the land benefited by the easement is to be a party whose consent is needed to release or vary easements. Details are to be provided prior to issue of any Occupation Certificate for stages 1,2 and 3.
- 59. Written evidence of arrangements being made with the Hunter Water Corporation for the provision of water supply and sewerage and with the electricity authority for the provision of overhead or underground electricity supply is to be submitted to the Principal Certifying Authority prior to the issue of the Subdivision Certificate.
- 60. Written evidence of arrangements being made with the telecommunications authority for the provision of underground telephone services to the lots is to be submitted to the Principal Certifying Authority prior to the issue of the Subdivision Certificate.

CONDITIONS TO BE SATISIFIED DURING THE OPERATION AND USE OF THE DEVELOPMENT FOR STAGES 1,2,3 AND 4

- 61. The landscaped areas are to be kept free of parked vehicles, stored goods, garbage or waste material and being permanently maintained.
- 62. The driveway crossing, private roads, parking areas and stormwater management system are to be properly maintained for the life of the development.
- 63. Proposed parking areas, vehicle bays, driveways and turning areas are to be maintained clear of obstruction and be used exclusively for purposes of car parking, loading and unloading, and vehicle access, respectively. Under no circumstances are such areas to be used for the storage of goods or waste materials.

- 64. The use and occupation of the premises, including all plant and equipment installed thereon, is not to give rise to any offensive noise, as defined under the Protection of the Environment Operations Act 1997 (NSW). Should Council consider offensive noise has emanated from the premises, the owner/occupier of the premises will be required to submit an acoustic assessment prepared by a suitably qualified acoustical consultant recommending appropriate acoustic measures necessary to ensure future compliance with this condition and will be required to implement such measures within a nominated period. Furthermore, written certification from the said consultant confirming the recommended acoustic measures have been satisfactorily implemented will be required to be submitted to Council prior to the expiration of the nominated period.
- 65. All external items of air conditioning plant are to be screened or positioned in such a manner as to not detract from the visual presentation of the building.

PART B - CONDITIONS APPLICABLE TO STAGE 1 ONLY

CONDITIONS TO BE SATISFIED PRIOR TO THE ISSUE OF A CONSTRUCTION CERTIFICATE FOR STAGE 1

- 66. All proposed planting and landscape elements indicated on the submitted landscape concept plan or otherwise required by the conditions of this consent are to be detailed on a comprehensive landscape plan and specification. The plan and specification are to be prepared in accordance with the provisions of Newcastle Development Control Plan 2012 and is to include details of the following:
 - a) cross sections through the site
 - b) proposed contours or spot levels
 - c) botanical names
 - d) quantities and container size of all proposed trees
 - e) shrubs and ground cover
 - f) details of proposed soil preparation
 - g) mulching and staking
 - h) treatment of external surfaces and retaining walls where proposed
 - i) drainage, location of taps and
 - j) maintenance periods.

The plan and specification are to be prepared by a qualified landscape designer and be included in documentation for any Construction Certificate application for Stage 1.

CONDITIONS TO BE SATISFIED PRIOR TO THE ISSUE OF AN OCCUPATION CERTIFICATE, A SUBDIVISION CERTIFICATE OR A STRATA CERTIFICATE FOR STAGE 1

- 67. A copy of the stormwater drainage design plans approved with the Construction Certificate with 'work as executed' levels indicated, shall be submitted to the Principal Certifying Authority and to The City of Newcastle prior to the issue of any Occupation Certificate. The plans shall be prepared by a Practising Professional Engineer or Registered Surveyor experienced in the design of stormwater drainage systems.
- 68. The water management measures as indicated on the submitted plans and Statement

- of Environmental Effects and/or as modified under the terms of this consent are to be implemented and the nominated fixtures and appliances are to be installed and operational prior to issue of an Occupation Certificate.
- 69. The survey plan for the portion of the land required for road widening and turning purposes adjacent to Max St frontage (Provision of a turning area at the end of Max Street as per concept civil plan Dwg No's CENG-353 & 354 Rev E dated 08/07/2020) is to be registered with the NSW Government Land & Property Information prior to issue of any occupation certificate for Stage 1 building works.
- 70. A Landscape Practical Completion Report is to be submitted to the Principal Certifier prior to the issue of an Occupation Certificate. The report is to verify that all landscape works have been carried out in accordance with the comprehensive landscape design plan and specifications that were required to be included in documentation for any Construction Certificate application and is to verify that an effective maintenance program has been commenced.

PART C - CONDITIONS APPLICABLE TO STAGE 2 ONLY

CONDITIONS TO BE SATISFIED PRIOR TO THE ISSUE OF A CONSTRUCTION CERTIFICATE FOR STAGE 2

- 71. All proposed planting and landscape elements indicated on the submitted landscape concept plan or otherwise required by the conditions of this consent are to be detailed on a comprehensive landscape plan and specification. The plan and specification are to be prepared in accordance with the provisions of Newcastle Development Control Plan 2012 and is to include details of the following:
 - a) cross sections through the site
 - b) proposed contours or spot levels
 - c) botanical names
 - d) quantities and container size of all proposed trees
 - e) shrubs and ground cover
 - f) details of proposed soil preparation
 - g) mulching and staking
 - h) treatment of external surfaces and retaining walls where proposed
 - i) drainage, location of taps and
 - maintenance periods.

The plan and specification are to be prepared by a qualified landscape designer and be included in documentation for any Construction Certificate application for Stage 2.

CONDITIONS TO BE SATISFIED PRIOR TO THE ISSUE OF AN OCCUPATION CERTIFICATE, A SUBDIVISION CERTIFICATE OR A STRATA CERTIFICATE FOR STAGE 2

72. A copy of the stormwater drainage design plans approved with the Construction Certificate with 'work as executed' levels indicated, shall be submitted to the Principal Certifying Authority and to The City of Newcastle prior to the issue of any Occupation Certificate. The plans shall be prepared by a Practising Professional Engineer or Registered Surveyor experienced in the design of stormwater drainage systems.

- 73. The water management measures as indicated on the submitted plans and Statement of Environmental Effects and/or as modified under the terms of this consent are to be implemented and the nominated fixtures and appliances are to be installed and operational prior to issue of an Occupation Certificate.
- 74. A Landscape Practical Completion Report is to be submitted to the Principal Certifier prior to the issue of an Occupation Certificate. The report is to verify that all landscape works have been carried out in accordance with the comprehensive landscape design plan and specifications that were required to be included in documentation for any Construction Certificate application and is to verify that an effective maintenance program has been commenced.

PART D - CONDITIONS APPLICABLE TO STAGE 3 ONLY

CONDITIONS TO BE SATISFIED PRIOR TO THE ISSUE OF A CONSTRUCTION CERTIFICATE FOR STAGE 3

- 75. All proposed planting and landscape elements indicated on the submitted landscape concept plan or otherwise required by the conditions of this consent are to be detailed on a comprehensive landscape plan and specification. The plan and specification are to be prepared in accordance with the provisions of Newcastle Development Control Plan 2012 and is to include details of the following:
 - a) cross sections through the site
 - b) proposed contours or spot levels
 - c) botanical names
 - d) quantities and container size of all proposed trees
 - e) shrubs and ground cover
 - f) details of proposed soil preparation
 - g) mulching and staking
 - h) treatment of external surfaces and retaining walls where proposed
 - i) drainage, location of taps and
 - j) maintenance periods.

The plan and specification are to be prepared by a qualified landscape designer and be included in documentation for any Construction Certificate application for Stage 3.

- 76. Certification is to be prepared by a Registered Surveyor and submitted to the Principal Certifying Authority at the stages of construction indicated:
 - a) On completion of ground floor construction, confirming that the floor levels are in accordance with the approved levels.
 - b) On completion of each subsequent floor level, confirming that the floor levels are in accordance with the approved levels.
 - c) When the roof has been completed, confirming that the building does not exceed the approved levels.

CONDITIONS TO BE SATISFIED PRIOR TO THE ISSUE OF AN OCCUPATION CERTIFICATE, A SUBDIVISION CERTIFICATE OR A STRATA CERTIFICATE FOR STAGE 3

- 77. A copy of the stormwater drainage design plans approved with the Construction Certificate with 'work as executed' levels indicated, shall be submitted to the Principal Certifying Authority and to The City of Newcastle prior to the issue of any Occupation Certificate. The plans shall be prepared by a Practising Professional Engineer or Registered Surveyor experienced in the design of stormwater drainage systems.
- 78. The water management measures as indicated on the submitted plans and Statement of Environmental Effects and/or as modified under the terms of this consent are to be implemented and the nominated fixtures and appliances are to be installed and operational prior to issue of an Occupation Certificate.
- 79. A Landscape Practical Completion Report is to be submitted to the Principal Certifier prior to the issue of an Occupation Certificate. The report is to verify that all landscape works have been carried out in accordance with the comprehensive landscape design plan and specifications that were required to be included in documentation for any Construction Certificate application and is to verify that an effective maintenance program has been commenced.

ADVISORY MATTERS

- If archaeological deposits or relics not considered in the supporting documents for this consnet are discovered, work must cease in the affected area(s) and the Heritage Council of NSW notified. Additional assessment and approval may be required prior to works continuing in the affected area(s) based on the nature of the discovery.
 - Note: The Heritage Council of NSW can be contacted on 02 9873 8500 or heritagemailbox@environment.nsw.au. A 'relic' is any deposit, object or material evidence that relates to the settlement of New South Wales, not being Aboriginal settlement, and is of State or local significance. It is an offence under the provisions of the Heritage Act 1977 (NSW) for a person to disturb or excavate any land on which the person has discovered a relic except in accordance with a gazetted exemption or an excavation permit issued by the Heritage Council of NSW.
- Retaining walls not clearly noted on the approved plans or outside of the parameters of 'exempt development', as specified in State Environmental Planning Policy (Exempt and Complying Development Codes) 2008, are to be subject to a separate development application. An application in this regard is to be approved prior to any works relating to such a retaining wall taking place.
- It is recommended that, prior to commencement of work, the free national community service 'Dial before you Dig' be contacted on 1100 or by fax on 1200 652 077 regarding the location of underground services in order to prevent injury, personal liability and even death. Inquiries should provide the property details and the nearest cross street/road.
- Any necessary alterations to public utility installations are to be at the developer/demolisher's expense and to the requirements of the City of Newcastle and any other relevant authorities. City of Newcastle and other service authorities should be contacted for specific requirements prior to the commencement of any works.
- Any approval for fences on side boundaries, common to other private properties, is independent of any consent or agreement which may be required from any adjoining owner under the provisions of the *Dividing Fences Act 1991*.
- Prior to commencing any building works, the following provisions of Part 6 of the

Environmental Planning and Assessment Act 1979 are to be complied with:

- a) A Construction Certificate is to be obtained; and
- b) A Principal Certifier is to be appointed for the building works and the City of Newcastle is to be notified of the appointment; and
- c) The City of Newcastle is to be given at least two days notice of the date intended for commencement of building works.
- Prior to the occupation or use of a new building, or occupation or use of an altered portion of, or an extension to a building, an Occupation Certificate is to be obtained from the Principal Certifier appointed for the proposed development. An application for an Occupation Certificate is to contain the information set out in Clause 149 of the Environmental Planning and Assessment Regulation 2000.
- It is an offence under the provisions of the *Protection of the Environment Operations*Act 1997 to act in a manner causing, or likely to cause, harm to the environment.

 Anyone allowing material to enter a waterway or leaving material where it can be washed off-site may be subject to a penalty infringement notice (ie 'on-the-spot fine') or prosecution.
- Failure to comply with the conditions of consent constitutes a breach of the Environmental Planning and Assessment Act 1979, which may be subject to a penalty infringement notice (ie 'on-the-spot fine') or prosecution.
- It is recommended that, prior to commencement of work, the free national community service 'Dial before you Dig' be contacted on 1100 or by fax on 1200 652 077 regarding the location of underground services in order to prevent injury, personal liability and even death. Inquiries should provide the property details and the nearest cross street/road.
- Any necessary alterations to public utility installations are to be at the developer/demolisher's expense and to the requirements of both Council and any other relevant authorities. Council and other service authorities should be contacted for specific requirements prior to the commencement of any works.
 - The applicants will need to apply with Dept. of Primary Industries (DPI previously known as NSW Office of Water) under the Water Management Act 2000 for a Groundwater Licence prior to the commencement of any extraction of groundwater. A copy of the Groundwater Licence will need to be provided to Council.
 - Groundwater shall not be allowed to be discharged into adjoining roads stormwater system, sewerage system etc. without the controlling authority's approval and/or owner's consent/s. Approval form the controlling authority and any requirements of the approving authority is to be complied with prior to the commencement of any extraction of groundwater.

END OF CONDITIONS

SCHEDULE 2

REASONS FOR THE DETERMINATION & CONSIDERATION OF COMMUNITY VIEWS

The determination decision was reached for the following reasons:

 The proposed development, subject to the recommended conditions, is consistent with the objectives of the applicable environmental planning instruments, being; Newcastle Local Environmental Plan 2012 (NLEP) and applicable State Environmental Planning Policies.

- The proposed development is, subject to the recommended conditions, consistent with the objectives of the Newcastle Development Control Plan 2012 (NDCP).
- The proposed development is considered to be of an appropriate scale and form for the site and the character of the locality.
- The proposed development has appropriate management and mitigation of impacts through conditions of consent.
- The proposed development, subject to the recommended conditions, will not result in unacceptable adverse impacts upon the natural or built environments.
- The proposed development is a suitable and planned use of the site and its approval is within the public interest.

REASONS WHY THE CONDITIONS HAVE BEEN IMPOSED

The following conditions are applied to:

- Confirm and clarify the terms of Council's determination;
- Identify modifications and additional requirements that will result in improved compliance, development and environmental outcomes;
- Prevent, minimise, and/or offset adverse environmental impacts including economic and social impacts;
- Set standards and measures for acceptable environmental performance; and
- Provide for the ongoing management of the development.

SUBSIDENCE ADVISORY NSW GENERAL TERMS OF APPROVAL

GENERAL TERMS OF APPROVAL Plans, standards and guidelines		
	Any amendments or subsequent modifications to the development may render these GTAs invalid.	
	If the proposed development is amended or the development consent modified, Subsidence Advisory NSW must be notified to determine if any variations to these GTAs are required.	
2.	This approval expires 5 years after the date the approval was granted if construction work has not physically commenced.	
3.	Subsidence Advisory NSW is to be notified of any changes to lot numbering and the registered DP number.	
4.	The edge of the shaft cap is to be surveyed.	
	Where structures are to be positioned within 2m of the surveyed shaft cap (the 2m buffer zone), the footings must be designed to span across the 2m buffer zone without any further loading on the 2m buffer zone.	
	Trafficking of the shaft area is to precluded vehicles and heavy machinery.	
	During construction works no additional loads are to be applied to the shaft capping slab.	
5.	Final designs of any structures to be constructed within 2m of the shaft are to be submitted to Subsidence Advisory for acceptance and shall include certification by a qualified structural engineer to the effect that the improvements will not place any additional load on the 2m buffer zone.	
6.	The proposed structure(s) associated with subdivision preliminary works shall be designed to be "safe, serviceable and readily repairable" using the subsidence parameters shown below, as outlined in Coffey report "Proposed residential"	

Subdivision and Development – 15 Duncan Close, Elermore Vale" dated 12 February 2018, ref 754-NTLGE213362-ABRev3.

Area 1:

- a) Maximum vertical subsidence: 100mm
- b) Maximum tensile strain: 1mm/m
- c) Maximum tilt: 5mm/m
- d) Tensile curvature (convex) radius: 10km

Area 2:

- a) Maximum vertical subsidence: 150mm
- b) Maximum tensile strain: 1mm/m
- Maximum compressive strain: 2mm/m
- d) Maximum tilt: 5mm/m
- e) Tensile curvature (convex) radius: 10km
- f) Compressive curvature (concave) radius: 5km

Area 3:

- a) Maximum vertical subsidence 100mm
- b) Maximum tensile strain: 1mm/m
- Maximum compressive strain: 1mm/m
- d) Maximum tilt: 3mm/m
- e) Tensile curvature (convex) radius: 10km
- f) Compressive curvature (concave) radius: 5km
- 7. Certification by a qualified engineer to the effect that the structure(s) associated with subdivision preliminary works will remain "safe, serviceable and readily repairable" taking into consideration the mine subsidence conditions and parameters outlined above.

Asset Protection Zones

The intent of measures is to provide sufficient space and maintain reduced fuel loads so as to ensure radiant heat levels of buildings are below critical limits and to prevent direct flame contact with a building. To achieve this, the following conditions shall apply:

 At the commencement of building works, or the issue of a subdivision certificate (whichever comes first) and in perpetuity, the entire property shall be managed as an Inner Protection Area (IPA) as outlined within section 4.1.3 and Appendix 5 of 'Planning for Bush Fire Protection 2006' and the NSW Rural Fire Service's document 'Standards for asset protection zones'.

Water and Utilities

The intent of measures is to provide adequate services of water for the protection of buildings during and after the passage of a bush fire, and to locate gas and electricity so as not to contribute to the risk of fire to a building. To achieve this, the following conditions shall apply:

- The provision of water, electricity and gas services are to comply with section 4.1.3 of 'Planning for Bush Fire Protection 2006'.
 - Fire hydrant spacing, sizing and pressures shall comply with Australian Standard AS 2419.1– 2005 'Fire Hydrant Installations'.
 - · Fire hydrants shall not be located within any road carriageway.

Access

The intent of measures for property access is to provide safe access to/from the public road system for fire fighters providing property protection during a bush fire and for occupants faced with evacuation. To achieve this, the following conditions shall apply:

- Property access roads for community title developments shall comply with sections 4.1.3(2) and 4.2.7 of 'Planning for Bush Fire Protection 2006', except where modified in the submitted bush fire assessment report prepared by Eadie Consulting Pty Ltd(dated 25 September 2017) as summarised below:
 - · Providing and alternative access road; and,
 - Providing a turning head/circle at the end of proposed Road 5.

Design and Construction

The intent of measures is that buildings are designed and constructed to withstand the potential impacts of bush fire attack. To achieve this, the following conditions shall apply:

- 4. New construction for Unit 18 for the entire roof, eastern and southern elevations shall comply with section 3 and section 7 (BAL 29) Australian Standard AS3959-2009 'Construction of buildings in bush fire-prone areas' or NASH Standard (1.7.14 updated) 'National Standard Steel Framed Construction in Bushfire Areas 2014' as appropriate and section A3.7 Addendum Appendix 3 of 'Planning for Bush Fire Protection 2006'.
- New construction for Unit 18 on the northern and western elevations shall comply with section 3 and section 6 (BAL 19) Australian Standard AS3959-2009 'Construction of buildings in bush fire-prone area' or NASH Standard (1.7.14 updated) 'National Standard Steel Framed Construction in Bushfire Areas – 2014' as appropriate and section A3.7 Addendum Appendix 3 of 'Planning for Bush Fire Protection 2006'.
- New construction for Unit 6 for the entire roof and on the eastern, southern and western elevations shall comply with section 3 and section 7 (BAL 29) Australian Standard AS3959-2009 'Construction of buildings in bush fire-prone areas' or NASH Standard (1.7.14 updated) 'National Standard Steel Framed Construction in Bushfire Areas – 2014' as appropriate and section A3.7 Addendum Appendix 3 of 'Planning for Bush Fire Protection 2006'.
- New construction for Unit 6 on the northern elevation shall comply with section 3 and section 6 (BAL 19) Australian Standard AS3959-2009 'Construction of buildings in bush fire-prone area' or NASH Standard (1.7.14 updated) 'National Standard Steel Framed Construction in Bushfire Areas – 2014' as appropriate and section A3.7 Addendum Appendix 3 of 'Planning for Bush Fire Protection 2006'.

- New construction for Units 19-23 and 3-5 for the entire roof, northern, eastern and southern elevations shall comply with section 3 and section 7 (BAL 29) Australian Standard AS3959-2009 'Construction of buildings in bush fire-prone areas' or NASH Standard (1.7.14 updated) 'National Standard Steel Framed Construction in Bushfire Areas – 2014' as appropriate and section A3.7 Addendum Appendix 3 of 'Planning for Bush Fire Protection 2006'.
- New construction for Units 19-23 and 3-5 on the western elevations shall comply with section 3 and section 6 (BAL 19) Australian Standard AS3959-2009 'Construction of buildings in bush fire-prone area' or NASH Standard (1.7.14 updated) 'National Standard Steel Framed Construction in Bushfire Areas – 2014' as appropriate and section A3.7 Addendum Appendix 3 of 'Planning for Bush Fire Protection 2006'.
- New construction for Units 1-2, 7-17, and 24-50 shall comply with Sections 3 and 5 (BAL 12.5) Australian Standard AS3959-2009 'Construction of buildings in bush fire-prone areas' or NASH Standard (1.7.14 updated) 'National Standard Steel Framed Construction in Bushfire Areas – 2014' as appropriate and section A3.7 Addendum Appendix 3 of 'Planning for Bush Fire Protection 2006'.

Landscaping

 Landscaping to the site is to comply with the principles of Appendix 5 of 'Planning for Bush Fire Protection 2006'.

ATTACHMENTS DISTRIBUTED UNDER SEPARATE COVER

DAC 15/09/2020 - DA2018/01331 - 15 DUNCAN CLOSE, ELERMORE VALE - STAGED DEVELOPMENT - RESIDENTIAL - MULTI DWELLING HOUSING (49 DWELLINGS) AND 50 LOT COMMUNITY TITLE SUBDIVISION

ITEM-35 Attachment C: Processing Chronology

THE CITY OF NEWCASTLE Report to Development Applications Committee Meeting on 15 September 2020



PROCESSING CHRONOLOGY

DA2018/01331 - 15 Duncan Close, Elermore Vale

22 November 2018	Application lodged
3 December 2018	Public notification (round one)
2 December 2019	Receipt of additional information and amended documents
17 December 2019	Public notification (round two)
21 July 2020	Public Voice Committee Meeting
15 September 2020	Development Application Committee

ATTACHMENTS DISTRIBUTED UNDER SEPARATE COVER

DAC 15/09/2020 - DA2018/01331 - 15 DUNCAN CLOSE, ELERMORE VALE - STAGED DEVELOPMENT - RESIDENTIAL - MULTI DWELLING HOUSING (49 DWELLINGS) AND 50 LOT COMMUNITY TITLE SUBDIVISION

ITEM-35 Attachment D: General Terms of Approval - Subsidence Advisory NSW



117 Bull Street, Newcastle West NSW 2302

Tel 02 4908 4300 | www.subsidenceadvisory.nsw.gov.au

24 Hour Emergency Service: Free Call 1800 248 083

ABN 87 445 348 918

Newcastle City Council **ATTN: Leah Lindsay**

Via Email: mail@ncc.nsw.gov.au

Our ref: TBA17-43300N1 & TSUB17-03617N1

Dear Leah

RE: PROPOSED AMENDMENTS TO BOUNDARIES, LOT NUMBERING AND FLOOR PLANS TO APPROVED 51 LOT SUBDIVISION AND ASSOCIATED 50 DWELLINGS AT 15 DUNCAN CLOSE ELERMORE VALE;

LOT 1 DP 1197128 - TBA17-43300N1 & TSUB17-03617N1 - DA 2018/01331 GENERAL TERMS OF APPROVAL

I refer to the above integrated development referred on 11 February 2019. Attached, please find Subsidence Advisory NSW General Terms of Approval (GTA) for the development of land as detailed above. Please note conditions are detailed under Schedule 2. The stamped approved plans are attached.

Once relevant documentation to meet the conditions in Schedule 2 are available, please submit via email to SA-Risk@finance.nsw.gov.au quoting reference **TBA17-43300N1 & TSUB17-03617N1**.

This satisfies the approval of Subsidence Advisory NSW under section 22 of the Coal Mine Subsidence Compensation Act 2017.

Should you have any questions about the attached general terms of approval I can be contacted by phone on 4908 4300 or via email at Shane.Mcdonald1@finance.nsw.gov.au

Yours faithfully,

Shane McDonald Senior Risk Engineer

16 May 2019

GENERAL TERMS OF APPROVAL

Issued in accordance with s.91A of the *Environmental Planning & Assessment Act* 1979 for the subdivision / development of land.

As delegate for Subsidence Advisory NSW under delegation executed 28 March 2019, general terms of approval are granted for the development described in Schedule 1, subject to the conditions attached in Schedule 2.

SCHEDULE 1

Ref: TBA17-43300N1 & TSUB17-03617N1

DA: **2018/01331**

Site Address: 15 DUNCAN CLOSE ELERMORE VALE

Lot and DP: LOT 1 DP 1197128

Proposal: AMENDMENTS TO BOUNDARIES, LOT NUMBERING AND

FLOOR PLANS TO APPROVED 51 LOT SUBDIVISION AND

ASSOCIATED 50 DWELLINGS

Mine Subsidence District: **NEWCASTLE**

SCHEDULE 2

GENERAL TERMS OF APPROVAL

GENERAL TERMS OF APPROVAL Plans, standards and guidelines		
	Any amendments or subsequent modifications to the development may render these GTAs invalid.	
	If the proposed development is amended or the development consent modified, Subsidence Advisory NSW must be notified to determine if any variations to these GTAs are required.	
2.	This approval expires 5 years after the date the approval was granted if construction work has not physically commenced.	
3.	Subsidence Advisory NSW is to be notified of any changes to lot numbering and the registered DP number.	
4.	The edge of the shaft cap is to be surveyed.	
	Where structures are to be positioned within 2m of the surveyed shaft cap (the 2m buffer zone), the footings must be designed to span across the 2m buffer zone without any further loading on the 2m buffer zone.	
	Trafficking of the shaft area is to precluded vehicles and heavy machinery.	
	During construction works no additional loads are to be applied to the shaft capping slab.	
5.	Final designs of any structures to be constructed within 2m of the shaft are to be submitted to Subsidence Advisory for acceptance and shall include certification by a qualified structural engineer to the effect that the improvements will not place any additional load on the 2m buffer zone.	
6.	The proposed structure(s) associated with subdivision preliminary works shall be designed to be "safe, serviceable and readily repairable" using the subsidence parameters shown below, as outlined in Coffey report "Proposed residential"	

Subdivision and Development – 15 Duncan Close, Elermore Vale" dated 12 February 2018, ref 754-NTLGE213362-ABRev3.

Area 1:

- a) Maximum vertical subsidence: 100mm
- b) Maximum tensile strain: 1mm/m
- c) Maximum tilt: 5mm/m
- d) Tensile curvature (convex) radius: 10km

Area 2:

- a) Maximum vertical subsidence: 150mm
- b) Maximum tensile strain: 1mm/m
- c) Maximum compressive strain: 2mm/m
- d) Maximum tilt: 5mm/m
- e) Tensile curvature (convex) radius: 10km
- f) Compressive curvature (concave) radius: 5km

Area 3:

- a) Maximum vertical subsidence 100mm
- b) Maximum tensile strain: 1mm/m
- c) Maximum compressive strain: 1mm/m
- d) Maximum tilt: 3mm/m
- e) Tensile curvature (convex) radius: 10km
- f) Compressive curvature (concave) radius: 5km
- 7. Certification by a qualified engineer to the effect that the structure(s) associated with subdivision preliminary works will remain "safe, serviceable and readily repairable" taking into consideration the mine subsidence conditions and parameters outlined above.

Dispute Resolution

If you are dissatisfied with the determination of this application an appeal may be formally submitted with the Chief Executive Officer for an independent internal review. The application must be made in writing and must provide reasons why the determination should be changed.

ATTACHMENTS DISTRIBUTED UNDER SEPARATE COVER

DAC 15/09/2020 - DA2018/01331 - 15 DUNCAN CLOSE, ELERMORE VALE - STAGED DEVELOPMENT - RESIDENTIAL - MULTI DWELLING HOUSING (49 DWELLINGS) AND 50 LOT COMMUNITY TITLE SUBDIVISION

ITEM-35 Attachment E: General Terms of Approval - NSW Rural Fire Service

All communications to be addressed to:

Headquarters
4 Murray Rose Ave
Sydney Olympic Park NSW 2127

Telephone: 1300 NSW RFS e-mail: records@rfs.nsw.gov.au

Headquarters Locked Bag 17 Granville NSW 2142

Facsimile: 8741 5433



The General Manager Newcastle City Council PO Box 489 NEWCASTLE NSW 2300

Your Ref: DA2018/01331 Our Ref: D18/8364 DA18120316395 JC

ATTENTION: lan Clark 7 June 2019

Dear Mr Clark

Integrated Development Application - 1//1197128 - 15 Duncan Close Elermore Vale 2287

I refer to your correspondence dated 13 May 2019 seeking general terms of approval for the above Integrated Development Application.

The New South Wales Rural Fire Service (NSW RFS) has considered the information submitted. General Terms of Approval, under Division 4.8 of the 'Environmental Planning and Assessment Act 1979', and a Bush Fire Safety Authority, under Section 100B of the 'Rural Fires Act 1997', are now issued subject to the following conditions:

Asset Protection Zones

The intent of measures is to provide sufficient space and maintain reduced fuel loads so as to ensure radiant heat levels of buildings are below critical limits and to prevent direct flame contact with a building. To achieve this, the following conditions shall apply:

 At the commencement of building works, or the issue of a subdivision certificate (whichever comes first) and in perpetuity, the entire property shall be managed as an Inner Protection Area (IPA) as outlined within section 4.1.3 and Appendix 5 of 'Planning for Bush Fire Protection 2006' and the NSW Rural Fire Service's document 'Standards for asset protection zones'.

Water and Utilities

The intent of measures is to provide adequate services of water for the protection of buildings during and after the passage of a bush fire, and to locate gas and electricity so as not to contribute to the risk of fire to a building. To achieve this, the following conditions shall apply:

ID:116395/112558/5 Page 1 of 3

- 2. The provision of water, electricity and gas services are to comply with section 4.1.3 of 'Planning for Bush Fire Protection 2006'.
 - Fire hydrant spacing, sizing and pressures shall comply with Australian Standard AS 2419.1– 2005 'Fire Hydrant Installations'.
 - Fire hydrants shall not be located within any road carriageway.

Access

The intent of measures for property access is to provide safe access to/from the public road system for fire fighters providing property protection during a bush fire and for occupants faced with evacuation. To achieve this, the following conditions shall apply:

- 3. Property access roads for community title developments shall comply with sections 4.1.3(2) and 4.2.7 of 'Planning for Bush Fire Protection 2006', except where modified in the submitted bush fire assessment report prepared by Eadie Consulting Pty Ltd(dated 25 September 2017) as summarised below:
 - Providing and alternative access road; and,
 - Providing a turning head/circle at the end of proposed Road 5.

Design and Construction

The intent of measures is that buildings are designed and constructed to withstand the potential impacts of bush fire attack. To achieve this, the following conditions shall apply:

- 4. New construction for Unit 18 for the entire roof, eastern and southern elevations shall comply with section 3 and section 7 (BAL 29) Australian Standard AS3959-2009 'Construction of buildings in bush fire-prone areas' or NASH Standard (1.7.14 updated) 'National Standard Steel Framed Construction in Bushfire Areas 2014' as appropriate and section A3.7 Addendum Appendix 3 of 'Planning for Bush Fire Protection 2006'.
- 5. New construction for Unit 18 on the northern and western elevations shall comply with section 3 and section 6 (BAL 19) Australian Standard AS3959-2009 'Construction of buildings in bush fire-prone area' or NASH Standard (1.7.14 updated) 'National Standard Steel Framed Construction in Bushfire Areas 2014' as appropriate and section A3.7 Addendum Appendix 3 of 'Planning for Bush Fire Protection 2006'.
- 6. New construction for Unit 6 for the entire roof and on the eastern, southern and western elevations shall comply with section 3 and section 7 (BAL 29) Australian Standard AS3959-2009 'Construction of buildings in bush fire-prone areas' or NASH Standard (1.7.14 updated) 'National Standard Steel Framed Construction in Bushfire Areas 2014' as appropriate and section A3.7 Addendum Appendix 3 of 'Planning for Bush Fire Protection 2006'.
- 7. New construction for Unit 6 on the northern elevation shall comply with section 3 and section 6 (BAL 19) Australian Standard AS3959-2009 'Construction of buildings in bush fire-prone area' or NASH Standard (1.7.14 updated) 'National Standard Steel Framed Construction in Bushfire Areas 2014' as appropriate and section A3.7 Addendum Appendix 3 of 'Planning for Bush Fire Protection 2006'.

- 8. New construction for Units 19-23 and 3-5 for the entire roof, northern, eastern and southern elevations shall comply with section 3 and section 7 (BAL 29) Australian Standard AS3959-2009 'Construction of buildings in bush fire-prone areas' or NASH Standard (1.7.14 updated) 'National Standard Steel Framed Construction in Bushfire Areas 2014' as appropriate and section A3.7 Addendum Appendix 3 of 'Planning for Bush Fire Protection 2006'.
- 9. New construction for Units 19-23 and 3-5 on the western elevations shall comply with section 3 and section 6 (BAL 19) Australian Standard AS3959-2009 'Construction of buildings in bush fire-prone area' or NASH Standard (1.7.14 updated) 'National Standard Steel Framed Construction in Bushfire Areas 2014' as appropriate and section A3.7 Addendum Appendix 3 of 'Planning for Bush Fire Protection 2006'.
- 10. New construction for Units 1-2, 7-17, and 24-50 shall comply with Sections 3 and 5 (BAL 12.5) Australian Standard AS3959-2009 'Construction of buildings in bush fire-prone areas' or NASH Standard (1.7.14 updated) 'National Standard Steel Framed Construction in Bushfire Areas 2014' as appropriate and section A3.7 Addendum Appendix 3 of 'Planning for Bush Fire Protection 2006'.

Landscaping

11. Landscaping to the site is to comply with the principles of Appendix 5 of 'Planning for Bush Fire Protection 2006'.

This letter is in response to a further assessment of the application submitted and supersedes our previous general terms of approval dated 10 January 2019.

Should you wish to discuss this matter please contact Joshua Calandra on 1300 NSW RFS.

Yours sincerely

Melen Jan

Nika Fomin

Manager, Planning & Environment Services (East)

For general information on bush fire protection please visit www.rfs.nsw.gov.au