## DAC 15/09/2020 - DA2020/00378 - 40C GIPPS STREET, CARRINGTON - DWELLING HOUSE - ALTERATIONS AND ADDITIONS

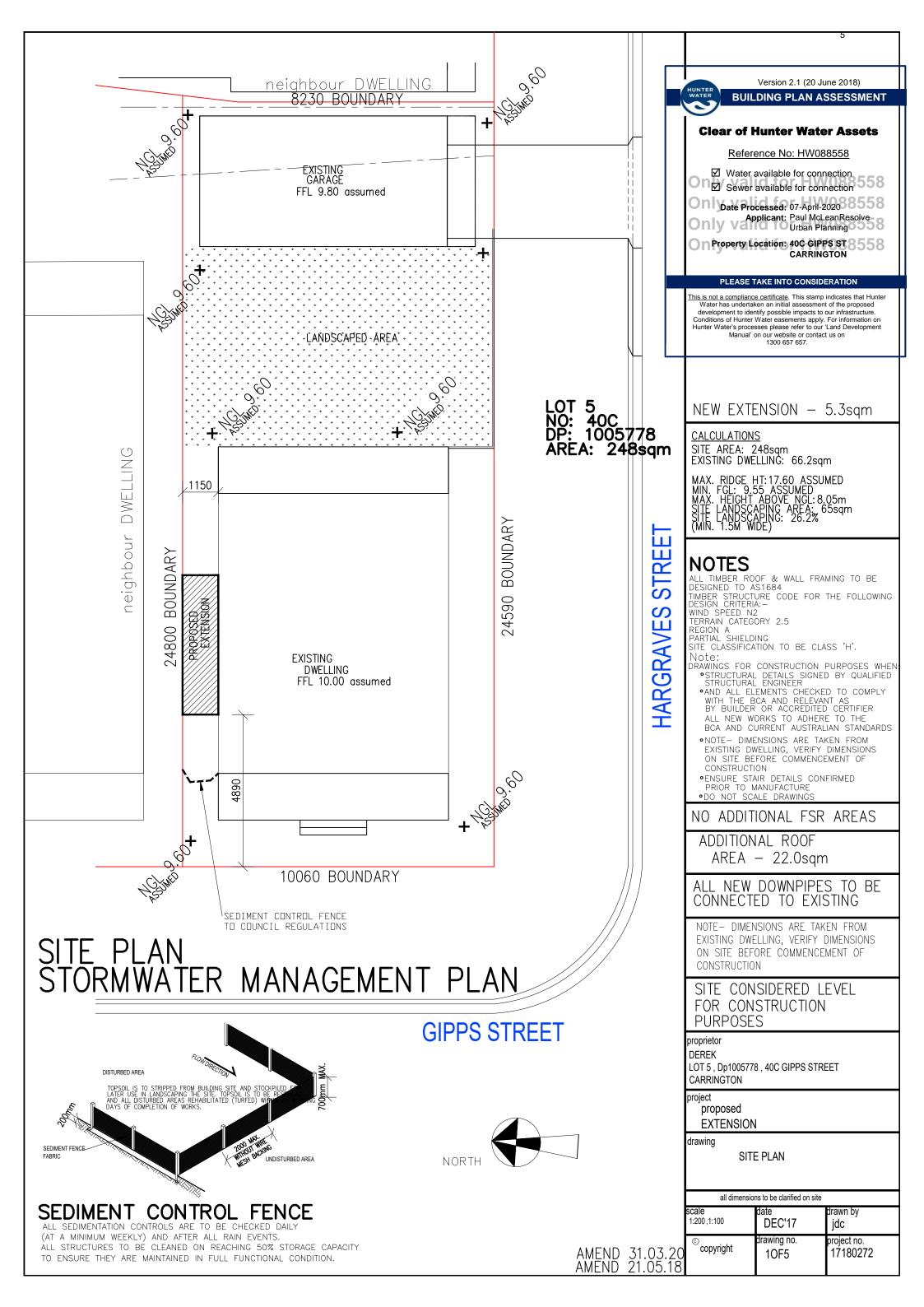
PAGE 3	ITEM-34	Attachment A:	Submitted Plans

PAGE 10 ITEM-34 Attachment B: Draft Schedule of Conditions

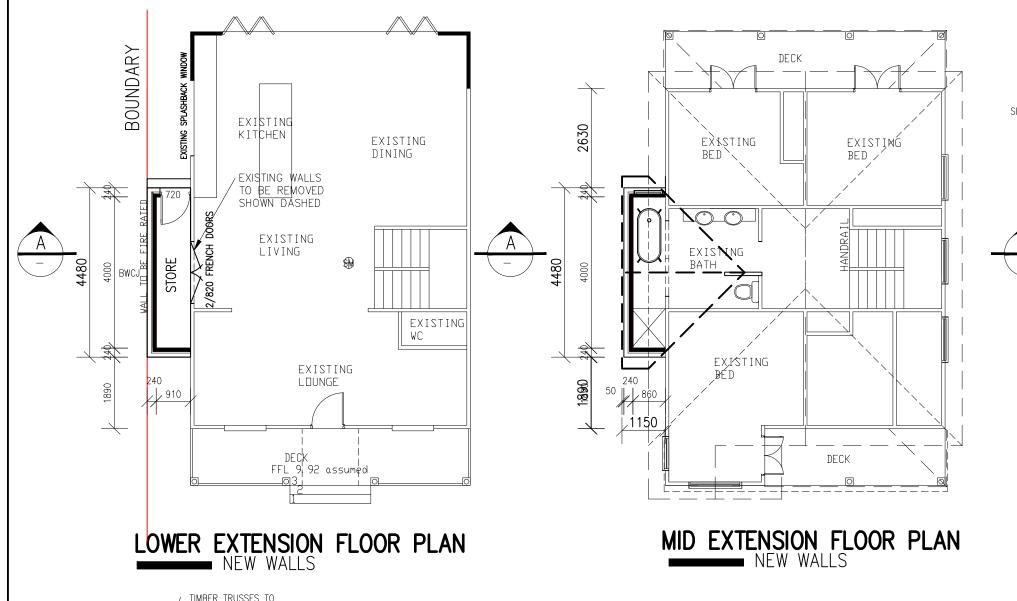
PAGE 17 ITEM-34 Attachment C: Processing Chronology

DAC 15/09/2020 - DA2020/00378 - 40C GIPPS STREET, CARRINGTON - DWELLING HOUSE - ALTERATIONS AND ADDITIONS

ITEM-34 Attachment A: Submitted Plans



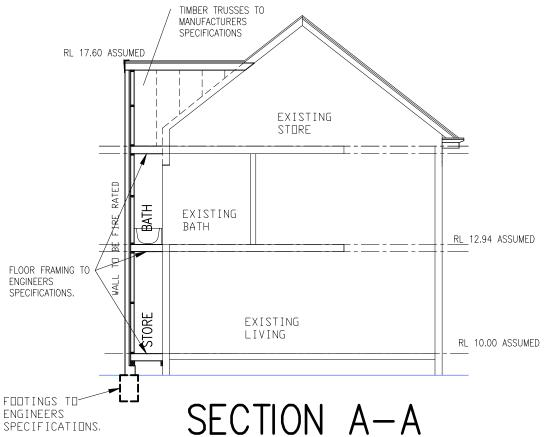




SELECTED SKY WINDOW EXISTING STORE

LOFT FLOOR PLAN

NOTES

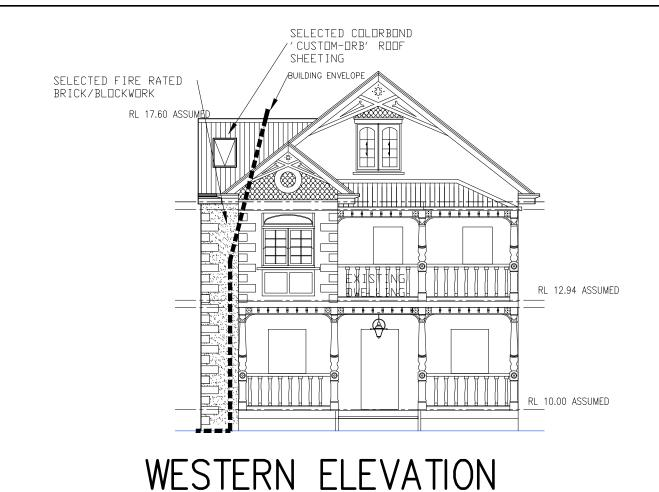


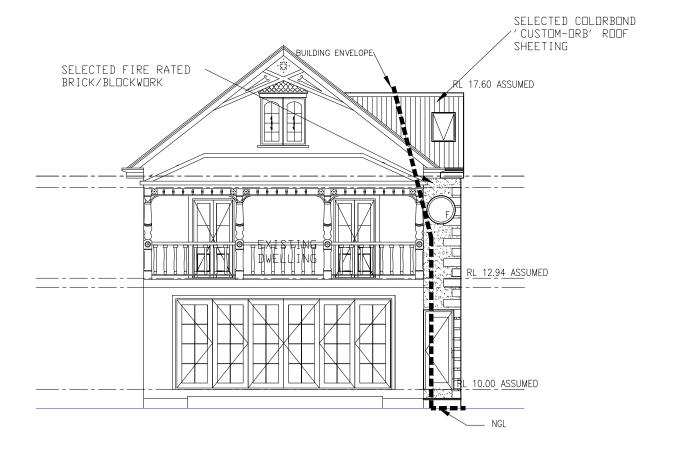
SPECIFICATIONS.

SHADOW DIAGRAMS FOR TRUE NORTH SHOWN AT 22ND JUNE **USING SHADOWDRAW PROGRAM** SHOW NEW SHADOWS ONLY FALLING ON EXISITNG DWELLING

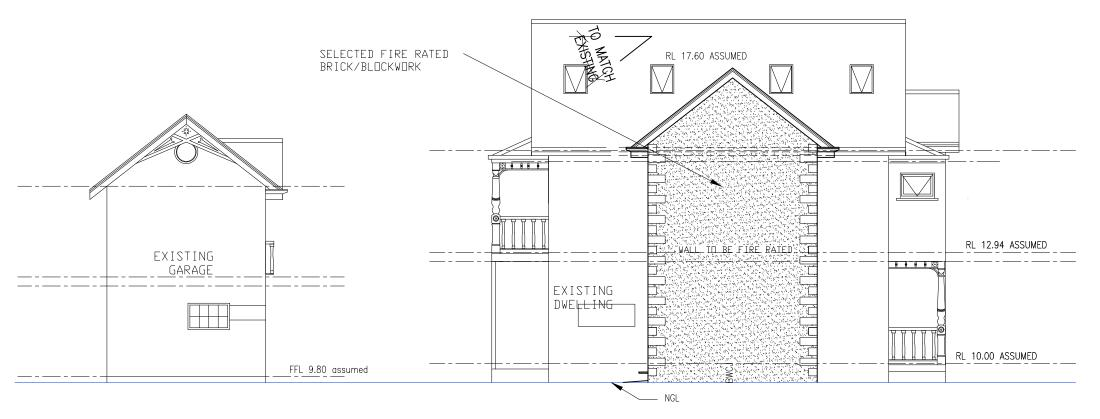


	∭ LIFT OFF BWCJBRICK C ♦ MECHANI	DETECTOR  HINGE ONTROL JOINT CAL EXHAUST LAYOUT TO SEPAL CTURES DETAILED S.	RATE
proprietor DEREK LOT 5 , Dp1005778 , 40C GIPPS STREET CARRINGTON			
project proposed EXTENSION			
	drawing FLOOR PLANS SECTION		
	all dimensions to be clarified on site		
	scale 1:200,1:100	date DEC'17	drawn by jdc
AMEND 31.03.20 AMEND 21.05.18	© copyright	drawing no. 20F5	project no. 17180272





# EASTERN ELEVATIONS



LOT 5 , Dp1005778 , 40C GIPPS STREET
CARRINGTON

project
proposed
EXTENSION

drawing

ELEVATIONS

all dimensions to be clarified on site
scale
1:200,1:100

AMEND 31.03.20

AMEND 21.05.18

LOT 5 , Dp1005778 , 40C GIPPS STREET
CARRINGTON

project
proposed
EXTENSION

drawing

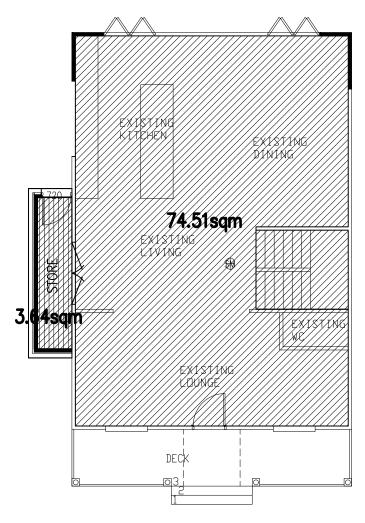
ELEVATIONS

all dimensions to be clarified on site
DEC'17
jdc

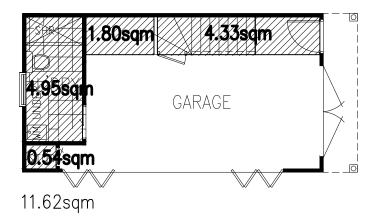
grawing no.
30F5
17180272

proprietor

NORTHERN ELEVATIONS







# FSR AREAS

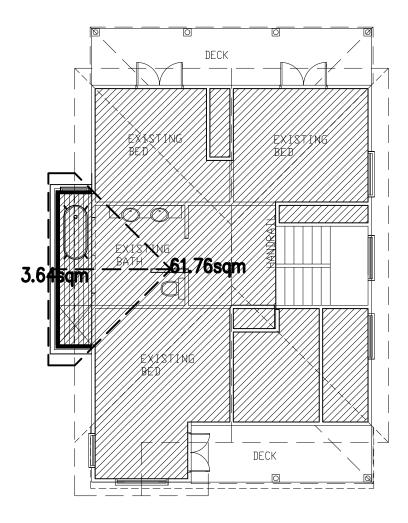
DWELLING -78.15sqm+65.40sqm

REAR STRUCTURE -11.62sqm+26.72sqm

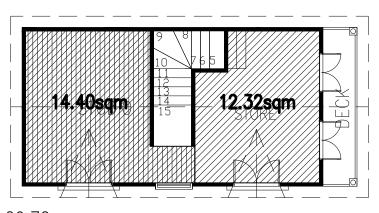
TOTAL -143.55sqm

TOTAL -38.34sqm

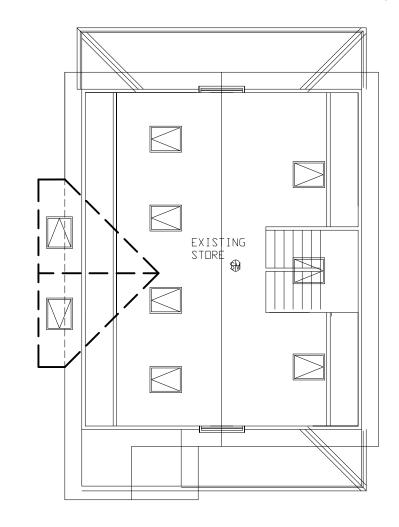
SITE TOTAL - 181.89sqm SITE AREA: 248sqm FSR - 0.7334




65.40sqm



26.72sqm





NORTH AMEND 10.08.20 © AMEND 15.07.20

	scale 1:200,1:100	ns to be clarified on site date DEC'17	drawn by jdc
8.20 7.20 3.20	© copyright	drawing no. 40F5	project no. 17180272

DRAINAGE / PLUMBING	LOCATE ALL EXISTING SERVICES PRIOR TO COMMENCEMENT OF CONSTRUCTION.ALL PLUMBING WORK SHALL COMPLY WITH HUNTER WATER CORPORATION REQUIREMENTS CONNECT ALL SUBSURFACE DRAINS TO EXISTING SYSTEM DOWNPIPES & GUTTERS TO CONNECT TO UPVC PIPE AND DISPENSED TO STORMWATER IN ACCORDANCE WITH COUNCIL'S REQUIREMENTS.INSTALL HOT WATER SERVICE AT AS3500—2013.ALL DRAINAGE WORK TO BE CARRIED OUT BY BY A LICENCED DRAINER.
ELECTRICIAN	ALL WORK TO BE CARRIED OUT TO AS3000-2007.ELECTRICAL INSTALLATION TO HOUSE IS TO BE CARRIED OUT IN ACCORDANCE WITH SAA WIRING RULES. LIGHT FITTINGS, SWITCHES AND OUTLETS TO OWNERS SELECTION AND LOCATION U.N.O
GLAZIER	ALL GLASS THROUGHOUT IS TO BE OF APPROVED MANUFACTURE. GLASS TO BE BACK PUTTIED, SPRIGGED INTO PRIMED OR OIL REBATES AND WEATHER PUTTIED.  NEW WINDOWS & DOORS SHALL BE SLIDING ALUMINIUM TO OWNER'S SELECTION TO MATCH STYLE OF EXISTING HOUSE U.N.O PROVIDE APPROVED FLASHING UNDER UNDER EACH WINDOW FRAME.
PAINTER WHERE REQUIRED	ALL PAINT COLOURS & FINISHES TO OWNER'S SELECTION ALL PAINT TO BE SUPPLIED BY A REPUTABLE MANUFACTURER. ALL PAINT TO BE APPLIED IN ACCORDANCE WITH MANUFACTURER'S SPECIFICATION.ALL SURFACES SHALL BE PREPARED PROPERLY.
GENERAL where required	DAMPCOURSE ON ALL BRICKWORK AT A LEVEL NOT HIGHER THAN THE BOTTOM OF FLOOR BEARERS, PROVIDE A CONTINUOUS RUN OF APPROVED DAMPCOURSE MATERIAL TO FULL WIDTH OF WALL THICKNESS AND TO ENGAGED PIERS AND PLACE UNDER ALL ANT CAPPING.  ANTCAPS CONTINUOUS ANT CAPPING SHALL BE PROVIDED AT LEVEL OF UNDERSIDE OF BEARERS, OVER ALL FOUNDATION WALLS AND PIERS, FENDER WALLS ETC. ANT CAPPING TO BE OF AN APPROVED MATERIAL.  SEDIMENT & EROSION CONTROL PROVIDE SILT FENCE AROUND COMPLETE SITE. PROVIDE 1000 WIDE CONSTRUCTION EXIT TO CONTAIN POLLUTED WATER.  RUBBISH CONTROL 1800 SQUARE × 1200 HIGH RUBBISH ENCLOSURE CONSTRUCTED OF 1800 HIGH STAR PICKETS, 1200
TILELAYER where required	COVER FLOOR OF BATHROOM, TOILETS AND LAUNDRY AND OTHERS AREAS INDICATED ON FIX TILES TO SURFACES OVER SUITABLE WATERPROOFED SHEET MATERIAL WITH APPROVED ADHESIVE PLAN WITH SELECTED TILES SET TO AN APPROVED PLAN. WHEN FIXING TO BRICKWORK USE 3:1 SAND/CEMENT
TIMBER	ALL TIMBER CONSTRUCTION TO BE IN ACCORDANCE WITH AS 1684.2-2010 'NATIONAL TIMBER FRAMING CODE' ALL WORKMANSHIP & MATERIALS SHALL COMPLY WITH SAA TIMBER STRUCTURES CODE AS1720 AND SAA TIMBER FRAMING CODE AS1684 AS APPLICABLE.TIMBER SHALL BE STRESS GRADE F7 UNSEASONED JOINT GRADE J4 U.N.O.TIMBER SIZES SHOWN ARE NOMINAL SAWN U.N.O. TIMBER SHALL BE FREE OF DEFECTS AT JOINTS
DESIGN WINDSPEED	(IN ACCORDANCE WITH AS1170 PART-WIND LOAD FOR HOUSING) WIND CLASSIFICATION (FROM TABLE 1.1, NSW TIMBER FRAMING CODE)  NOTE: MINIMUM 2 BRACING UNITS EACH EXTERNAL WALL BRACING LOCATIONS MAY BE VARIED PROVIIDING MINIMUM NUMBERS ARE MAINTAINED.  TYPE A OR TYPE B IN ACCORDANCE WITH AS1684 OR NSW TIMBER FRAMING MANUAL.
GENERAL	THESE DRAWINGS SHALL BE READ IN CONJUNCTION WITH ALL ARCHITECTURAL DRAWINGS AND SPECIFICATIONS ANY DISCREPANCY SHALL BE REFERED TO THE ENGINEER BEFORE PROCEEDING. ALL MATERIALS AND WORKMANSHIP SHALL BE IN ACCORDANCE WITH THE RELEVANT AND CURRENT SAA CODES EXCEPT WHERE VARIED BY THE PROJECT SPECIFICATION. ALL DIMENSIONS SHALL BE VARIFIED BY THE BUILDER ON SITE. ENGINEERS DRAWINGS SHALL NOT BE SCALED. DESIGN LIVE LOADS:— INTERNAL FLOORS 1.5 KPa ROOF 0.25 KPa
CONCRETE	ALL WORKMANSHIP AND MATERIALS SHALL BE IN ACCORDANCE WITH AS 3600. CONCRETE QUALITY SHALL BE AS FOLLOWS:—FOOTINGS AND PIERS —MIN f'c = 20MPa EXTERNAL SLABS — MIN f'c = 32 MPa INTERNAL SLABS — MIN f'c = 25 MPa. CLEAR COVER TO REINFORCEMENT SHALL BE AS FOLLOWS:— 40mm TO UNPROTECTED GROUND30mm TO MEMBERANE 45mm TO EXTERNAL EXPOSURES 20mm TO INTERNAL SURFACES. MINIMUM LAP OF FABRIC SHALL BE TWO (2) TRANSVERSE WIRES PLUS 30mm. TRENCH MESH BAR SPLICE MIN 500mm. AT 'T' INTERSECTIONS BARS ARE TO CONTINUE ACROSS INTERSECTION. AT 'L' BARS ARE TO BE BENT AND LAPPED 500mm. INTERSECTIONS OUTER.CURING COMPOUND IS TO BE APPLIED TO SLABS WITHIN 2 HOURS OF FINISHING. ALL CONCRETE IS TO BE MECHANICALLY VIBRATED.CONCRETE SIZES SHOWN DO NOT INCLUDE THICKNESS OF APPLIED FINISHES. ALL CONCRETE TO BE PLACED IN ACCORDANCE WITH SECTION 19 OF AS 3600. REINFORCEMENT SHALL COMPLY WITH:—AS 1304 — TRENCH MESH AND FABRIC AS 1302 — REINFORCING BARS.EXPOSURE CLASSIFICATION TO AS 3600 CONCRETE SURFACES IS:—INTERNAL:— A1 EXTERNAL:— B1
FOUNDATIONS	FOOTINGS HAVE BEEN DESIGNED TO ENGINEERS REQUIREMENTS. TO AS 2870.1 1988. FURTHER GEOTECHNICAL EVIDENCE MAY LEAD TO AMENDMENTS TO FOOTING REQUIREMENTS. FOOTINGS HAVE BEEN DESIGNED FOR THE FOLLOWING ALLOWABLE BEARING PRESSURES:— FOOTINGS: 100 KPa. FOUNDATION MATERIAL SHALL BE APPROVED FOR THIS PRESSURE BEFORE PLACING CONCRETE IN FOOTINGS.  ALL FOOTINGS TO BE FOUNDED INTO NATURAL GROUND TO THE SATISFACTION OF THE SUPERVISING ENGINEER. AREA BENEATH FOUNDATIONS TO BE CLEAR OF ALL ORGANIC MATERIAL. ENGINEER MAY REQUIRE EDGE BEAMS TO BE DEEPENED AND/OR PIERING AFTER INSPECTION OF EXCAVATION.  REFERENCE TO CSIRO PUBLICATION SHEET No: 10-91 DATED NOVEMBER 1988 "A GUIDE TO HOME OWNERS ON FOUNDATION MAINTENANCE AND FOOTING PERFORMANCES" IS REFERENCED TO PROVIDE THE FOR NORMAL GARDEN AND SITE CONDITIONS. OWNERS RESPONSIBILITIES
BRICKWORK where required	ALL MASONRY CONSTRUCTION AND MATERIALS SHALL BE IN ACCORDANCE WITH AS 3700. BRICKS USED IN LOAD BEARING WALLS SHALL HAVE A MINIMUM COMPRESSION STRENGTH OF 12 MPg. MORTAR SHALL BE CLASSIFICATION M3 AND SHALL BE FRESHLY PREPARED AND COMPOSED OF CEMENT: LIME: SAND IN THE RATIO OF 1: 1: 6 AND HAVE A MINIMUM COMPRESSIVE STRENGTH OF 2.8 MPg AT 28 DAYS.MORTAR BED THICKNESS SHALL NOT EXCEED 10mm. WALL TIES SHALL BE MANUFACTURED OF STAINLESS STEEL AND BE PLACED AS FOLLOWS: (A) IN GENERAL WORK @ 600 cts IN EACH DIRECTION.  (B) ADJACENT TO LATERAL SUPPORTS, CONTROL JOINTS AND OPENINGS @ 300 cts. WHERE SLABS OR BEAMS PROVIDE 15mm WIDE CONTROL JOINTS IN BRICKWORK AT 7000mm MAXIMUM CENTRES.  BEAR INTO MASONRY THE TOP COURSE SHALL BE LEVEL, SMOOTH AND COVERED WITH TWO(2) LAYERS OF PRE— CREASED IRON SLIP JOINT OR OTHER APPROVED MATERIAL MASONRY WALLS SHALL BE FIXED TO ADJACENT ELEMENT WITH STAINLESS STEEL TIES TO THE APPROVAL OF THE ENGINEER.

proprietor DEREK LOT 5 , Dp1005778 , 40C GIPPS STREET CARRINGTON			
project proposed EXTENSION			
drawing SPECIFICATIONS			
all dimensions to be clarified on site			
scale NA	date DEC'17	drawn by jdc	
© copyright	drawing no. 50F5	project no. 17180272	

AMEND 31.03.20 AMEND 21.05.18

DAC 15/09/2020 - DA2020/00378 - 40C GIPPS STREET, CARRINGTON - DWELLING HOUSE - ALTERATIONS AND ADDITIONS

ITEM-34 Attachment B: Draft Schedule of Conditions

### DRAFT SCHEDULE OF CONDITIONS



Application No: DA2020/00378

**Land:** Lot 5 DP 1005778

**Property Address:** 40C Gipps Street Carrington NSW 2294

**Proposed Development:** Dwelling house - alterations and additions

### SCHEDULE 1

#### APPROVED DOCUMENTATION

1. The development is to be implemented in accordance with the plans and supporting documents set out in the following table except where modified by any conditions of this consent.

Plan No / Supporting Document	Reference / Version	Prepared by	Dated
			0.4./0.0./0.0.0
Site Plan	17180272	jdc	31/03/2020
Floor Plans & Section	17180272	jdc	31/03/2020
Elevations	17180272	jdc	31/03/2020
FSR Plan	17180272	jdc	10/08/2020
Specifications	17180272	jdc	31/03/2020

In the event of any inconsistency between conditions of this development consent and the plans/supporting documents referred to above, the conditions of this development consent prevail.

## CONDITIONS TO BE SATISFIED PRIOR TO THE COMMENCEMENT OF WORK AND DURING THE CONSTRUCTION PHASE

- 2. Building demolition is to be planned and carried out in accordance with *Australian Standard 2601:2001 The Demolition of Structures*.
- 3. The demolisher is to ensure that all demolition material is kept clear of the public footway and carriageway as well as adjoining premises.
- 4. A Registered Surveyor's certificate detailing the setting out of the proposed building on the site, including the relationship of the set out building to property boundaries, is to be submitted to the Principal Certifier before construction is commenced.
- 5. Any alteration to natural surface levels on the site is to be undertaken in such a manner as to ensure that there is no increase in surface water runoff to adjoining properties or that runoff is impounded on adjoining properties, as a result of the development.
- 6. Any black glassy slag excavated during earthworks, that will not be covered by building structures or reburied on site, is to be removed for disposal at the Summerhill Waste Management Centre or another approved waste disposal site. Any such action is to be verified by the submission of evidence of disposal to the Principal Certifier, eg

copy of docket from disposal centre.

- 7. During construction works, an assessment of acid sulfate soil potential is to be undertaken in the area of excavation. If acid sulfate soils are found to be present, soils are to be treated in accordance with the New South Wales Acid Sulfate Soil Management Advisory Committee's 'Acid Sulfate Soil Manual'.
- 8. A rigid and durable sign is to be erected on any site on which building work, subdivision work or demolition work is being carried out, before the commencement of the work:
  - a) showing the name, address and telephone number of the Principal Certifier for building work and subdivision work, and
  - b) showing the name, address and telephone number of the Principal Contractor for any building work and also including a telephone number on which the Principal Contractor may be contacted at any time for business purposes, and
  - c) stating that unauthorised entry to the work site is prohibited, and
  - d) being erected in a prominent position that can be read easily by anyone in any public road or other public place adjacent to the site.

Any such sign is to be maintained while the building work, subdivision work or demolition work is being carried out.

- 9. All building work is to be carried out in accordance with the provisions of the National Construction Code.
- 10. In the case of residential building work for which the Home Building Act 1989 requires there to be a contract of insurance in force, such a contract of insurance is to be in force before any building work authorised to be carried out by this consent commences.
- 11. All building materials, plant and equipment is to be placed on the site of the development, to ensure that pedestrian and vehicular access in public places is not restricted and to prevent damage to the road reserve. The storage of building materials on City of Newcastle reserves, including the road reserve, is not permitted.
- 12. A separate application is to be lodged and consent obtained from the City of Newcastle for all works within the road reserve, pursuant to Section 138 of the *Roads Act 1993*, prior to the commencement of works.
- 13. All roof and surface waters are to be conveyed to the street gutter by way of a sealed pipe system, extending through the footway to City of Newcastle requirements, in accordance with Element 7.06 'Stormwater' of Newcastle Development Control Plan 2012.
- 14. Construction/demolition work that generates noise that is audible at residential premises is to be restricted to the following times:
  - Monday to Friday, 7:00 am to 6:00 pm and
  - Saturday, 8:00 am to 1:00 pm.

No noise from construction/demolition work is to be generated on Sundays or public holidays.

15. City of Newcastle's 'Prevent Pollution' sign is to be erected and maintained in a conspicuous location on or adjacent to the property boundary, so it is clearly visible to the public, or at other locations on the site as otherwise directed by the City of Newcastle, for the duration of demolition and construction work.

The sign can be obtained by presenting your development application receipt at City of Newcastle's Customer Enquiry Centre, Wallsend Library or the Master Builders Association Newcastle.

- 16. Erosion and sediment control measures are to be implemented prior to the commencement of works and maintained during the period of demolition and/or construction in accordance with the requirements of Managing Urban Stormwater: Soils and Construction 4<sup>th</sup> Edition Vol. 1 (the 'Blue Book') published by Landcom, 2004. Controls are not to be removed until the site is stable with all bare areas supporting an established vegetative cover.
- 17. The following waste management measures are to be implemented during construction:
  - a) waste container of at least one cubic metre capacity shall be provided, maintained and regularly serviced from the commencement of operations until the completion of the building for the reception and storage of waste generated by the construction of the building and associated waste
  - b) the waste container is to be, at minimum, constructed with a 'star' picket (corners) and weed control mat (sides), or equivalent. The matting is to be securely tied to the pickets
  - c) appropriate provision is to be made to prevent wind blown rubbish leaving the site and
  - d) footpaths, road reserves and public reserves are to be maintained clear of rubbish, building materials and all other items.

Note: Fines may be issued for pollution/littering offences under the *Protection of the Environment Operations Act 1997* (NSW)

## CONDITIONS TO BE SATISFIED PRIOR TO THE ISSUE OF AN OCCUPATION CERTIFICATE, A SUBDIVISION CERTIFICATE OR A STRATA CERTIFICATE

- 18. All public footways, footpaving, kerbs, gutters and road pavement damaged during the works are to be immediately repaired following the damage, to a condition that provides for safe use by pedestrians and vehicles. Full restoration of the damage is to be carried out to City of Newcastle's satisfaction prior to the completion of demolition work or prior to the issue of any Occupation Certificate in respect of development involving building work.
- 19. All works within the road reserve required by this consent are to be completed prior to the issue of a Occupation Certificate.

### **ADVISORY MATTERS**

- Development applications are not assessed against the provisions of the National Construction Code. An application to modify the application under the *Environmental* Planning and Assessment Act 1979 will be required if design amendments that cause the proposal to be inconsistent with the development consent are necessary to comply with the provisions of the Building Code of Australia.
- It is recommended that, prior to commencement of work, the free national community service 'Dial before you Dig' be contacted on 1100 or by fax on 1200 652 077 regarding the location of underground services in order to prevent injury, personal liability and even death. Inquiries should provide the property details and the nearest cross street/road.

- Any necessary alterations to public utility installations are to be at the developer/demolisher's expense and to the requirements of the City of Newcastle and any other relevant authorities. City of Newcastle and other service authorities should be contacted for specific requirements prior to the commencement of any works.
- Prior to commencing any building works, the following provisions of Part 6 of the *Environmental Planning and Assessment Act 1979* are to be complied with:
  - a) A Construction Certificate is to be obtained; and
  - b) A Principal Certifier is to be appointed for the building works and the City of Newcastle is to be notified of the appointment; and
  - c) The City of Newcastle is to be given at least two days notice of the date intended for commencement of building works.
- Prior to the occupation or use of a new building, or occupation or use of an altered
  portion of, or an extension to a building, an Occupation Certificate is to be obtained
  from the Principal Certifier appointed for the proposed development. An application for
  an Occupation Certificate is to contain the information set out in Clause 149 of the
  Environmental Planning and Assessment Regulation 2000.
- It is an offence under the provisions of the *Protection of the Environment Operations*Act 1997 to act in a manner causing, or likely to cause, harm to the environment.

  Anyone allowing material to enter a waterway or leaving material where it can be washed off-site may be subject to a penalty infringement notice (ie 'on-the-spot fine') or prosecution.
- Failure to comply with the conditions of consent constitutes a breach of the *Environmental Planning and Assessment Act 1979*, which may be subject to a penalty infringement notice (ie 'on-the-spot fine') or prosecution.

### **END OF CONDITIONS**

### **SCHEDULE 2**

## REASONS FOR THE DETERMINATION & CONSIDERATION OF COMMUNITY VIEWS

The determination decision was reached for the following reasons:

- The proposed development, subject to the recommended conditions, is consistent with the objectives of the applicable environmental planning instruments, being; *Newcastle Local Environmental Plan 2012* (NLEP) and applicable State Environmental Planning Policies.
- The proposed development is, subject to the recommended conditions, consistent with the objectives of the Newcastle Development Control Plan 2012 (NDCP).
- The proposed development is considered to be of an appropriate scale and form for the site and the character of the locality.
- The proposed development has appropriate management and mitigation of impacts through conditions of consent.
- The proposed development, subject to the recommended conditions, will not result in unacceptable adverse impacts upon the natural or built environments.
- The proposed development is a suitable and planned use of the site and its approval is within the public interest.
- The City of Newcastle has considered and accepted the proposed Floor Space Ratio development standard variation made under Clause 4.6 of the Newcastle Local Environmental Plan 2012. The proposed 22% variation is considered acceptable in the particular circumstances of this case as the variation will not significantly overshadow the neighbouring properties, obstruct significant view corridors or result in negative privacy issues.
- No objections were received and negligible neighbour impacts are anticipated.

#### REASONS WHY THE CONDITIONS HAVE BEEN IMPOSED

The following conditions are applied to:

- Confirm and clarify the terms of Council's determination;
- Identify modifications and additional requirements that will result in improved compliance, development and environmental outcomes;
- Prevent, minimise, and/or offset adverse environmental impacts including economic and social impacts;
- Set standards and measures for acceptable environmental performance; and
- Provide for the ongoing management of the development.

DAC 15/09/2020 – DA2020/00378 – 40C GIPPS STREET, CARRINGTON – DWELLING HOUSE – ALTERATIONS AND ADDITIONS

ITEM-35 Attachment C: Processing Chronology

### THE CITY OF NEWCASTLE Report to Development Applications Committee Meeting on 15 September 2020



## **PROCESSING CHRONOLOGY**

### DA2020/00378 - 40C Gipps Street, Carrington

14 April 2020 - Application lodged

17 April 2020 - Public notification

15 September 2020 - Application presented to the Development

Applications Committee (DAC) meeting